FREESTANDING RETAIL BUILDING



PROPERTY DESCRIPTION

5,504 SF Freestanding Building on 0.49+/- Acres with 150+/- front feet on Nova Road.

Could be two first floor retail units; four restrooms on the first floor, 30' x 40' warehouse with 14' ceiling height and two overhead doors 10' wide x 12' high plus 14' x 27' storage, and a second floor large 1,200 SF one bedroom apartment.

Pylon Sign has tremendous visibility to north and south bound traffic.

Parking for up to 20 vehicles.

Secure window guards.

High traffic location with several auto dealerships in close proximity along Nova Road.

Zoning permitted uses include: Office, Retail, Medical, Pharmacy, Upper Story Dwelling, Restaurant, Boat or Marine Sales & Service, Car Wash or Auto Detailing, etc. Owner will consider holding financing.

LOCATION DESCRIPTION

Located on the west side of Nova Road between Mason Avenue and International Speedway Boulevard. Approximately 4.3 miles to Interstate 95 and 0.8 miles to International Speedway Boulevard.

OFFERING SUMMARY

SALE PRICE:	\$799,000
LOT SIZE:	0.49+/- Acres
BUILDING SIZE:	First Floor 4,304 SF Second Floor 1,200 SF Total 5,504 SF
YEAR BUILT:	1986 & 2003
PARCEL NO:	5238-17-07-0120
TRAFFIC COUNT:	35,500 AADT
ZONING:	BR-2, Business Retail

LOCATION ADDRESS

550 N. Nova Road Daytona Beach, FL 32114

JOHN W. TROST, CCIM



ADDITIONAL PHOTOS







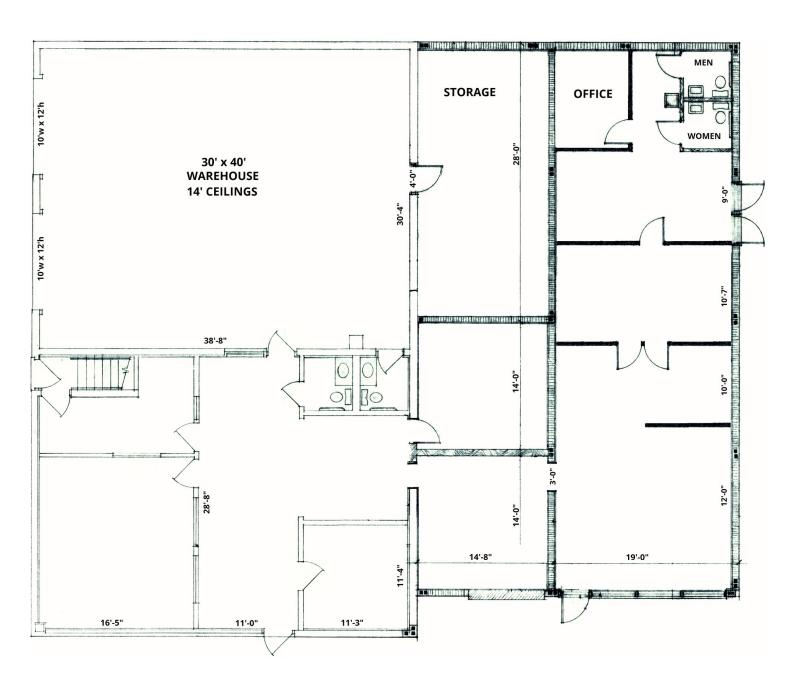




JOHN W. TROST, CCIM Principal | Senior Advisor O: 386.301.4581 | C: 386.295.5723 john.trost@svn.com



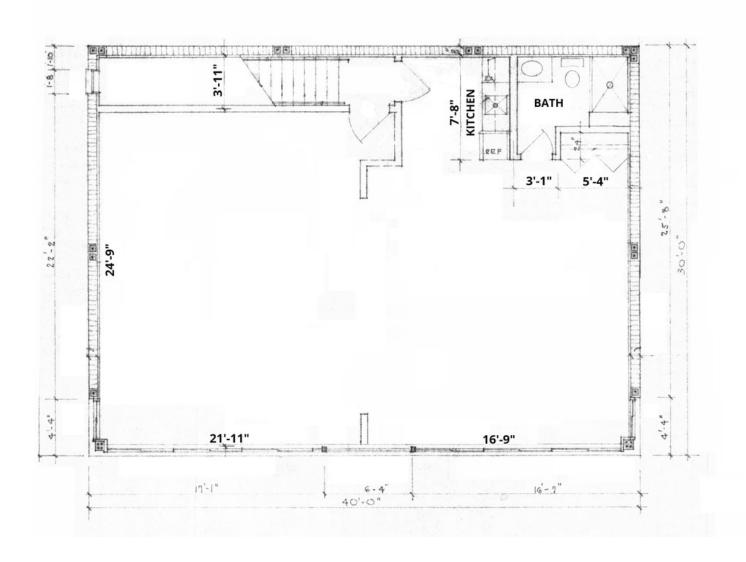
FLOOR PLAN FIRST FLOOR



JOHN W. TROST, CCIM

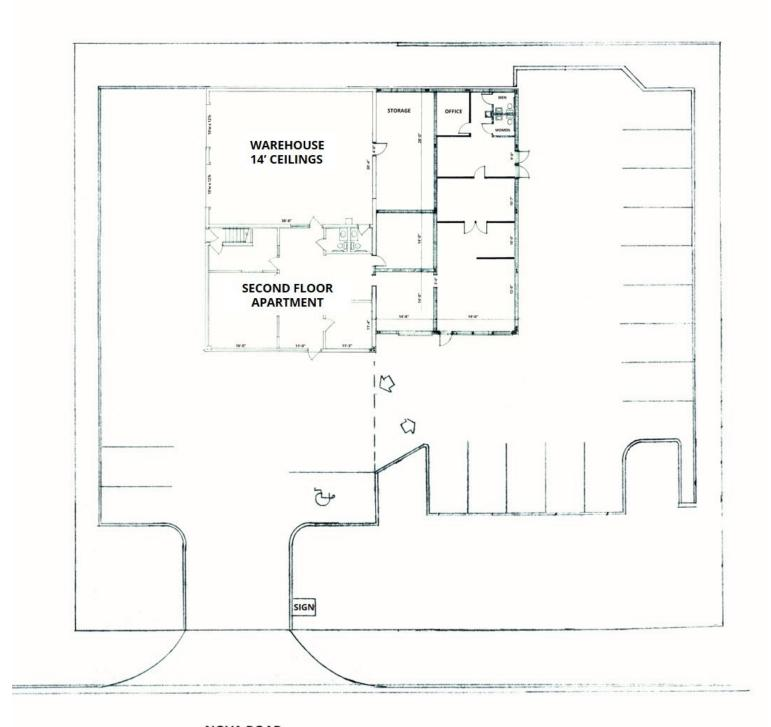


FLOOR PLAN SECOND FLOOR



JOHN W. TROST, CCIM





NOVA ROAD

JOHN W. TROST, CCIM



LOCATION MAPS





JOHN W. TROST, CCIM Principal | Senior Advisor O: 386.301.4581 | C: 386.295.5723 john.trost@svn.com



DEMOGRAPHICS MAP & REPORT



POPULATION	1 MILE	3 MILES	5 MILES
TOTAL POPULATION	12,080	69,051	128,743
AVERAGE AGE	31.6	36.0	40.7
AVERAGE AGE (MALE)	31.2	34.8	38.7
AVERAGE AGE (FEMALE)	31.5	38.2	43.0
HOUSEHOLDS & INCOME	1 MILE	3 MILES	5 MILES
HOUSEHOLDS & INCOME TOTAL HOUSEHOLDS	1 MILE 4,125	3 MILES 29,499	5 MILES 58,423
TOTAL HOUSEHOLDS	4,125	29,499	58,423

^{*} Demographic data derived from 2010 US Census

JOHN W. TROST, CCIM

