EXECUTIVE SUMMARY

• 3705 Murrell Rd Rockledge, FL 32955



OFFERING SUMMARY

Sale Price: \$1,242,200

Price / SF: \$318.51

Lot Size: 1.0 Acres

Year Built: 2005

Building Size: 3,900 SF

M-U Zoning:

APN#: 25-36-22-00-266

PROPERTY OVERVIEW

Fully- lease retail plaza available in Rockledge Surrounded by national and regional retailers

Cross Easement with Walgreens

Monument Signage

LOCATION OVERVIEW

Well located retail plaza at Murrell Rd & Barnes Blvd

High traffic counts Heavy retail area

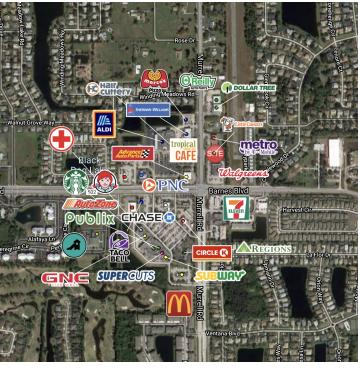
1.8 miles to 1 - 95

1.5 miles to Hwy US-I

ADDITIONAL PHOTOS

• 3705 Murrell Rd Rockledge, FL 32955





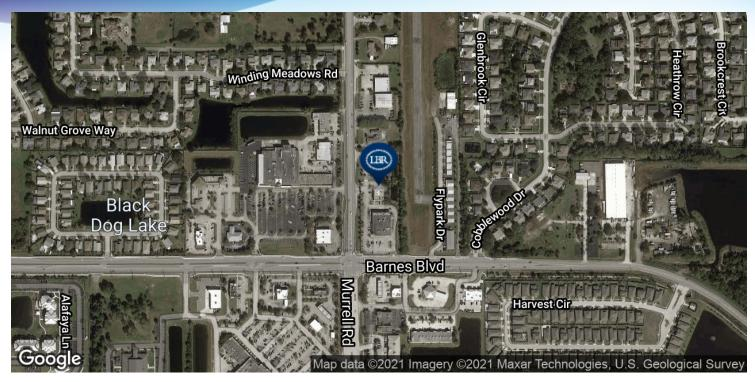


JEFFERY T. ROBISON, CCIM

Principal | Broker 321.722.0707 X13 jeff@teamlbr.com Lightle Beckner Robison
321.722.0707 • teamlbr.com
70 W. Hibiscus Blvd.,
Melbourne, FL 32901

LOCATION MAP

• 3705 Murrell Rd Rockledge, FL 32955

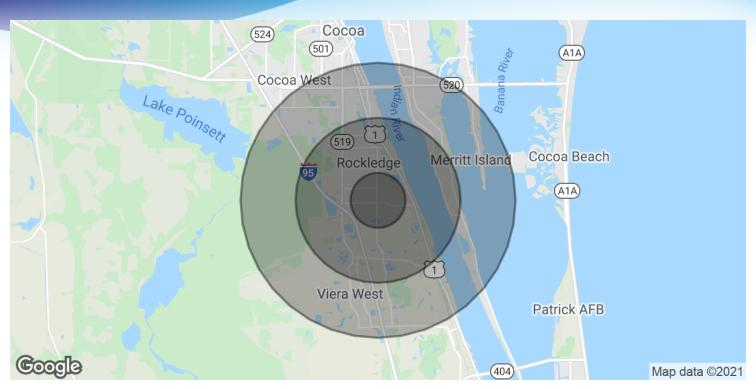




Principal | Broker 321.722.0707 X13 jeff@teamlbr.com Lightle Beckner Robison 321.722.0707 • teamlbr.com 70 W. Hibiscus Blvd., Melbourne, FL 32901

DEMOGRAPHICS MAP & REPORT

• 3705 Murrell Rd Rockledge, FL 32955



POPULATION	I MILE	3 MILES	5 MILES
Total Population	5,269	34,206	71,903
Average age	43.4	43.8	44.3
Average age (Male)	43.8	43.8	43.9
Average age (Female)	43.0	43.5	44.6
HOUSEHOLDS & INCOME	I MILE	3 MILES	5 MILES
Total households	1,975	13,179	29,115
# of persons per HH	2.7	2.6	2.5
Average HH income	\$75,428	\$78,803	\$73,426
Average house value	\$216,341	\$254,583	\$256,998

^{*} Demographic data derived from 2010 US Census