
# TURTLE CREEK RESIDENTIAL DEVELOPMENT LAND

### VERO BEACH, FL | INDIAN RIVER COUNTY

## 283 ± ACRES TOTAL





# SPECIFICATIONS & FEATURES

Acreage: 283 ± acres Sale Price: \$9,000,000

Price per Acre: \$31,803

**Permitted Lots:** Previous preliminary approvals for 550 Single-Family Lots and 200 Multi-Family Units

Price per Lot: \$12,000

**Lot Inventory:** Previously received preliminary approval for 750 units.

Site Address: 1395 27TH AV SW, Vero Beach, FL 32968

County: Indian River

**Zoning/FLU:** PUD- approximately 1/4 with a Future Land Use of L-1 allowing 3 units per AC and 3/4 - L-2 allowing up to 6 units per AC

**Uplands/Wetlands:** Approximately 264.2 acres uplands 18.1 wetland

Utilities & Water Source: Available to the site



**Taxes:** \$58,381.45 - 2019 **Planning/Permits:** Previously received preliminary approval for a PUD Golf community called "The Colony".

**Nearest Intersection:** 17th St SW and 27th Ave **Nearest Points of Interest:** Property approximately 1/2 mile south of Oslo Rd with Publix anchored shopping center

**Road Frontage:** 1/2 mile on 43rd Ave, 1/2 mile on 17th St SW, 1/2 mile on 27th Ave and 4,500 FT on 13th St SW

Turtle Creek Residential Development Land is 283 acres located in Vero Beach in Indian River County. While this property remains mostly in its native state of pines and oak trees, the land provides good drainage and access infrastructure with roads on each side. Road frontage is located on 43rd Ave, 27th Ave and 13th St SW allowing for multiple access points for potential residential development. Out of the total 283 acres, 211 acres have a future land use of L-2 allowing up to six units per acre and 72 acres with a future land use of L-1 allowing up to three units per acre. The property is surrounded by popular neighborhoods incuding Millstone Landings, Facon Trace, The Grove and Majestic Oaks. Residential Builders in these communities include: GHO Homes, Lennar, GL Homes, Maronda Homes and DR Horton.

Turtle Creek Residential Development Land has little wetlands and was previously approved PUD for a golf course community. This site is approximately 1/2 mile south of Oslo Rd where a Publix is located in the anchored shopping center. This residential site is conveniently located 10-minutes to Vero Beach, 20 minutes to South Beach Park, and 20 minutes to Fort Pierce. This location provides endless possibilities in a well-developed area close to multiple beaches perfect for enjoying the coastal Florida lifestyle.







### SVNsaunders.com



# LOCATION & DRIVING DIRECTIONS

### Parcel IDs: 33392700001009000001.0,

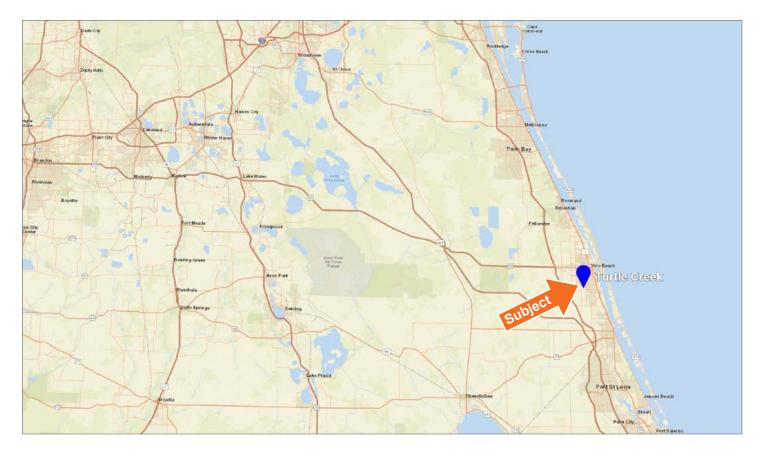
3339270000100900001.1, 3339270000100900002.0, 33392700001010000001.0, 33392700001011000001.0, 33392700001011000002.0, 33392700001012000001.0, 33392700001014000001.0, 33392700001014000002.0, 33392700001015000001.0, 33392700001016000001.0, 33392700001016000002.0

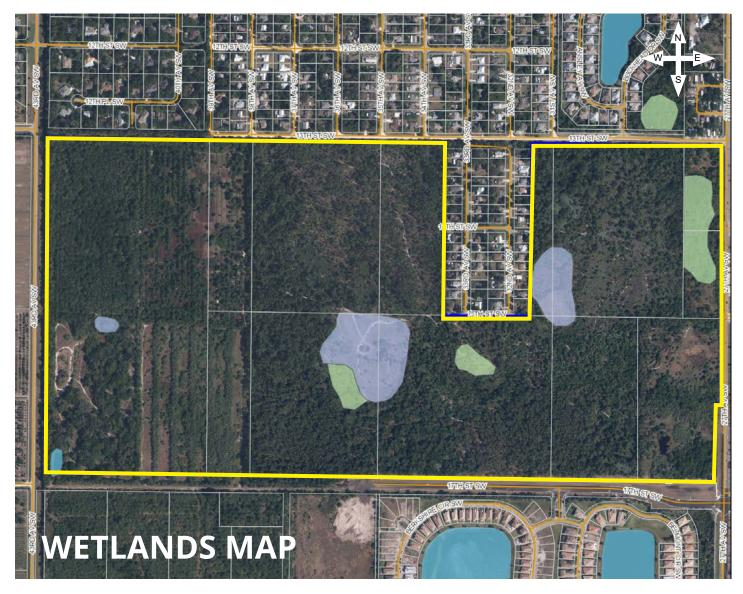
### GPS Location: 27.578966, -80.415158

#### **Driving Directions:**

- From the intersection of SR60 and I-95 in Vero Beach,
- Travel east on SR60 6.3 Miles to 27th Ave.
- Turn right on 27th ave and travel south 3.5miles to Oslo Rd.
- Continue south on 27th Ave another 1/2 mile to the property on the right.

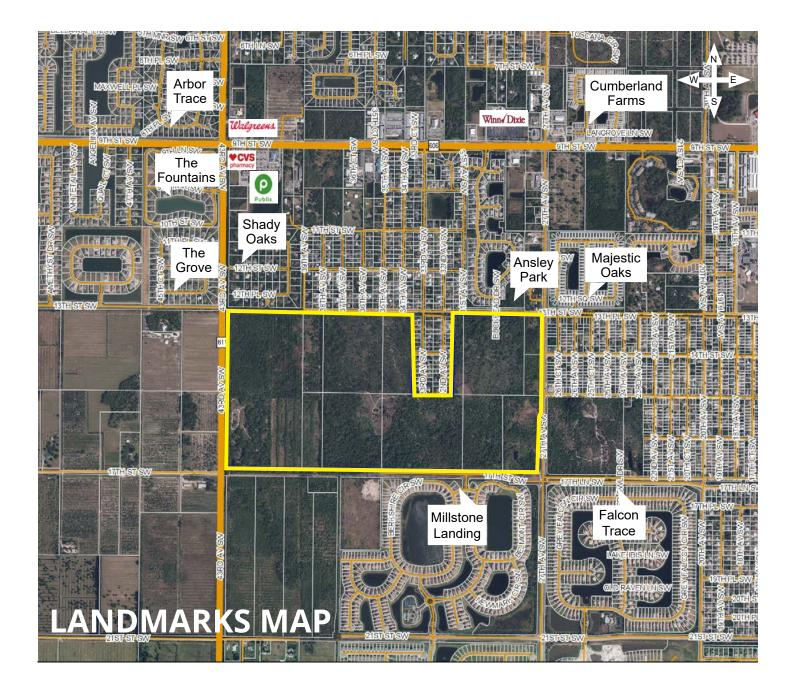
**Showing Instructions:** Contact the listing agents Jeff Cusson, 772.332.9070 or Tom Jerkins, Grow Florida Land Realty, 772.473.9754 for more information.





Note: Streets MapWise County Boundaries Polygons Drawing Lines Drawing Labels Drawing Points Drawing Parcel Outlines Water Wetland Hardwoods Bay Swamps Mangrove Swamps Shrub Swamps Bottomland Hardwood Forest Mixed Wetland Hardwoods Wetlands Coniferous Forest Cypress Pond Pine Wetlands Forested Mixed Freshwater Marshes Saltwater Marshes Wet Prairies Emergent Aquatic Vegetation Mixed Scrub-Shrub Wetlands Non-Vegetated Wetlands

### SVNsaunders.com





114 N. Tennessee Ave. 3rd Floor Lakeland, FL 33801 625 66th Ave SW Vero Beach, FL 32968

> **283 ± Acres • Property has frontage on 43rd Ave, 27th Ave and 13th St SW** 211 ± acres with a Future Land Use of L-2 allowing up to six units per acre 72 ± acres with a Future Land Use of L-1 allowing up to three units per acre

## Visit SVNsaunders.com and search for: Turtle Creek

Jeff Cusson, CCIM, 772.332.9070 | jeffcusson@svn.com Tom Jerkins, Grow Florida Land Realty, 772.473.9754 | tom@premiercitrus.com



LAKELAND OFFICE: 114 N. Tennessee Ave. 3rd Floor Lakeland, FL 33801 863.648.1528 - Main Office

APERA 2011-2018 BEST BECKERAGES LAKE CITY OFFICE: 356 NW Lake City Avenue Lake City, FL 32055 386.438.5896 ©2020 SVN | Saunders Ralston Dantzler Real Estate. All SVN® Offices Independently Owned and Operated Saunders Ralston Dantzler Real Estate is regarded as an authority on all types of Florida land and conservation easements, transacting over \$2.5 billion in sales since 1996. Offering land, forestry, and conservation easement real estate services through Saunders Ralston Dantzler Real Estate and the Saunders Real Estate Forestry Group, the Saunders team of land professionals offices advisory and transactional services through their nome office in Lakeland, FL, the North Florida office in Lake City, FL, and the South Georgia office in Thomasville, GA. We provide services to land and commercial clients through our commercial real estate brokerage, Saunders Ralston Dantzler Real Estate.

031020-A