

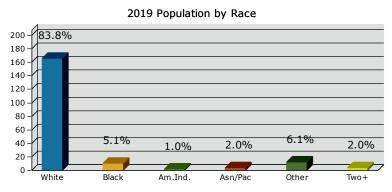
Graphic Profile

518 US-301, Sumterville, Florida, 33585 2 518 US-301, Sumterville, Florida, 33585

Ring: 1 mile radius

Prepared by Esri

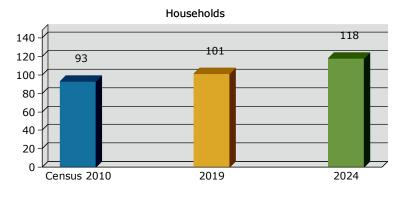
Latitude: 28.76357 Longitude: -82.06285

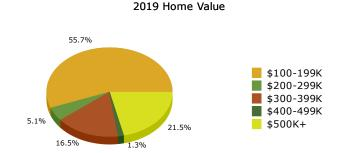


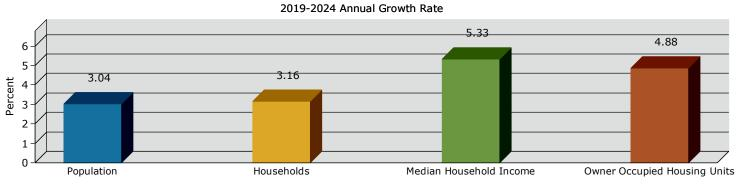
4.6% 12.2% 17.3% <5 5-19 11.2% 5.1% 20-24 25-34 35-44 12.7% 45-54 22.8% 55-64 14.2% 65+

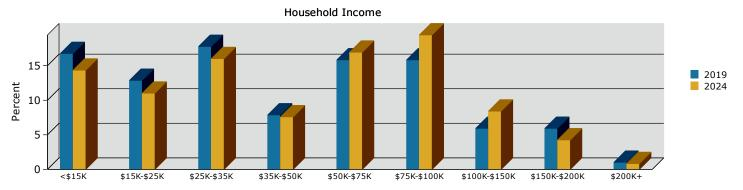
2019 Population by Age

2019 Percent Hispanic Origin:10.6%









Source: U.S. Census Bureau, Census 2010 Summary File 1. Esri forecasts for 2019 and 2024.

©2019 Esri Page 1 of 3



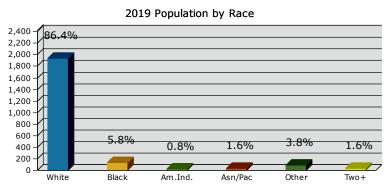
Graphic Profile

518 US-301, Sumterville, Florida, 33585 2 518 US-301, Sumterville, Florida, 33585

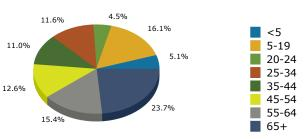
Ring: 3 mile radius

Prepared by Esri

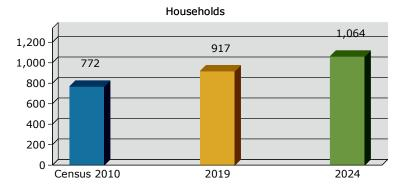
Latitude: 28.76357 Longitude: -82.06285



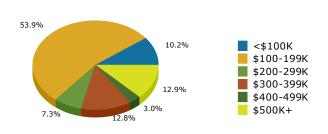
2019 Population by Age



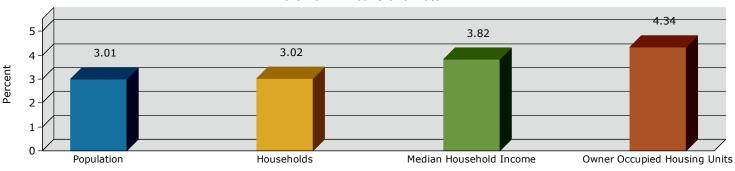


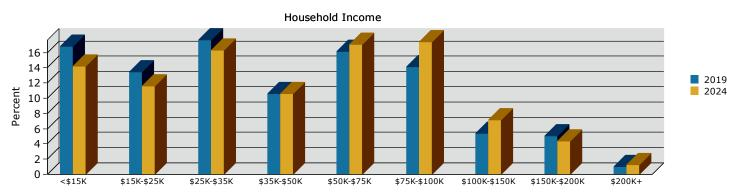


2019 Home Value



2019-2024 Annual Growth Rate





Source: U.S. Census Bureau, Census 2010 Summary File 1. Esri forecasts for 2019 and 2024.

©2019 Esri



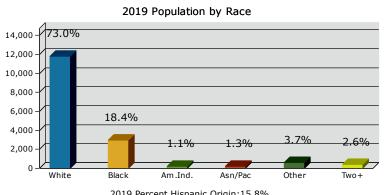
Graphic Profile

518 US-301, Sumterville, Florida, 33585 2 518 US-301, Sumterville, Florida, 33585

Ring: 5 mile radius

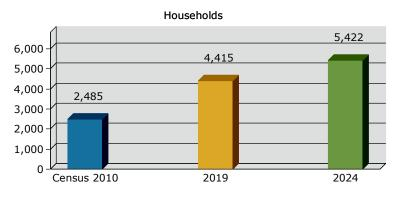
Prepared by Esri

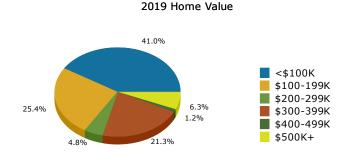
Latitude: 28.76357 Longitude: -82.06285

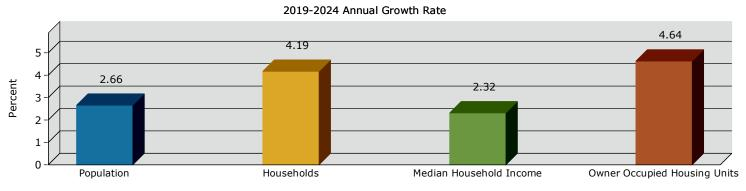


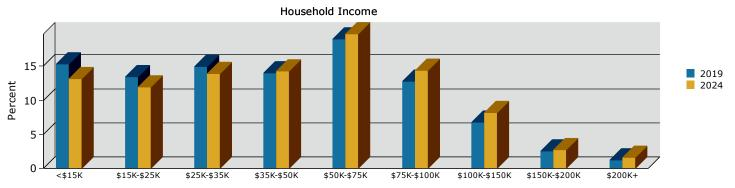
2019 Population by Age 19.1% 4 9% <5 10.6% 5-19 19.5% 3.5% 20-24 25-34 35-44 15.3% 45-54 55-64 14.6% 12.5% 65+

2019 Percent Hispanic Origin:15.8%









Source: U.S. Census Bureau, Census 2010 Summary File 1. Esri forecasts for 2019 and 2024.

©2019 Esri

Page 3 of 3