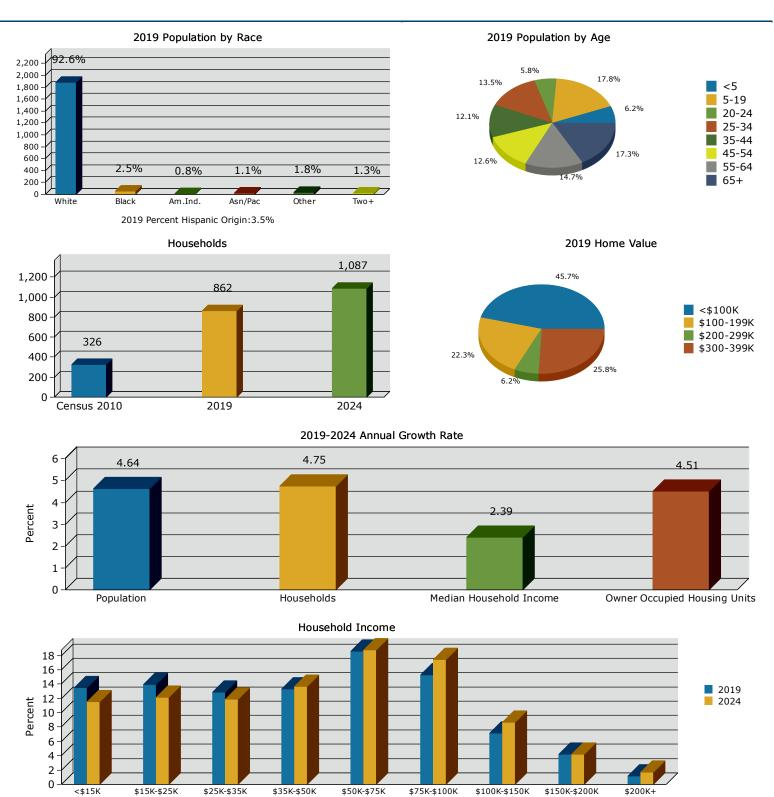


Graphic Profile

3402 N US-301, Wildwood, Florida, 34785 Ring: 1 mile radius

Prepared by Esri

Latitude: 28.80587 Longitude: -82.04565



Source: U.S. Census Bureau, Census 2010 Summary File 1. Esri forecasts for 2019 and 2024.

©2019 Esri Page 1 of 3

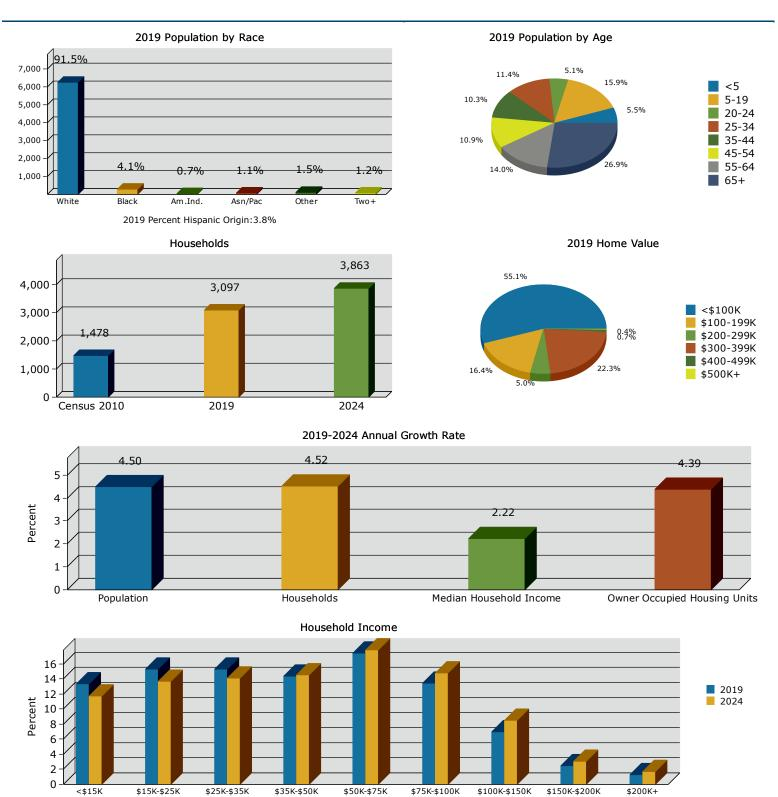


Graphic Profile

3402 N US-301, Wildwood, Florida, 34785 Ring: 3 mile radius

Prepared by Esri

Latitude: 28.80587 Longitude: -82.04565



Source: U.S. Census Bureau, Census 2010 Summary File 1. Esri forecasts for 2019 and 2024.

©2019 Esri Page 2 of 3

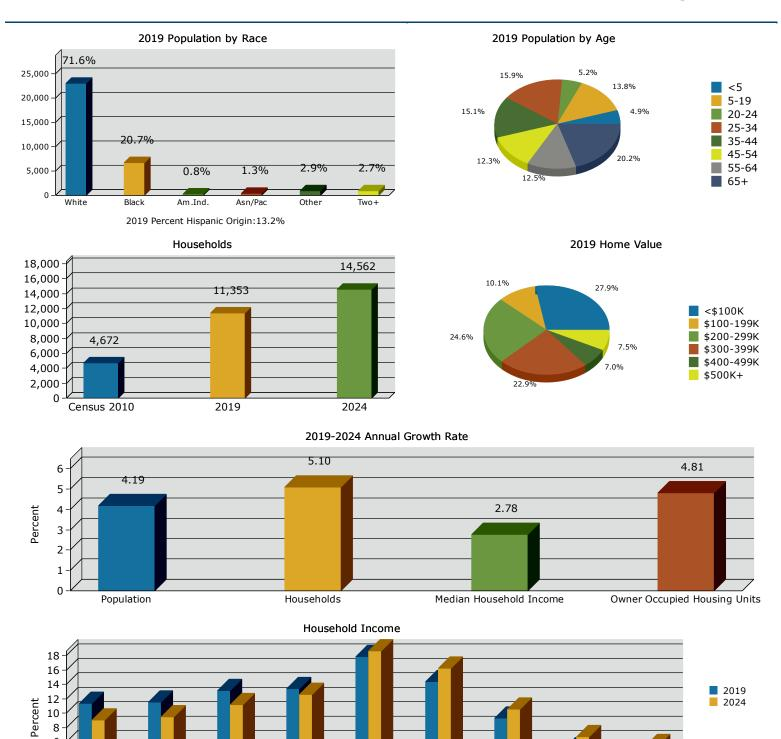


Graphic Profile

3402 N US-301, Wildwood, Florida, 34785 Ring: 5 mile radius

Prepared by Esri

Latitude: 28.80587 Longitude: -82.04565



Source: U.S. Census Bureau, Census 2010 Summary File 1. Esri forecasts for 2019 and 2024.

\$25K-\$35K

\$35K-\$50K

<\$15K

\$15K-\$25K

©2019 Esri Page 3 of 3

\$75K-\$100K

\$100K-\$150K

\$150K-\$200K

\$200K+

\$50K-\$75K