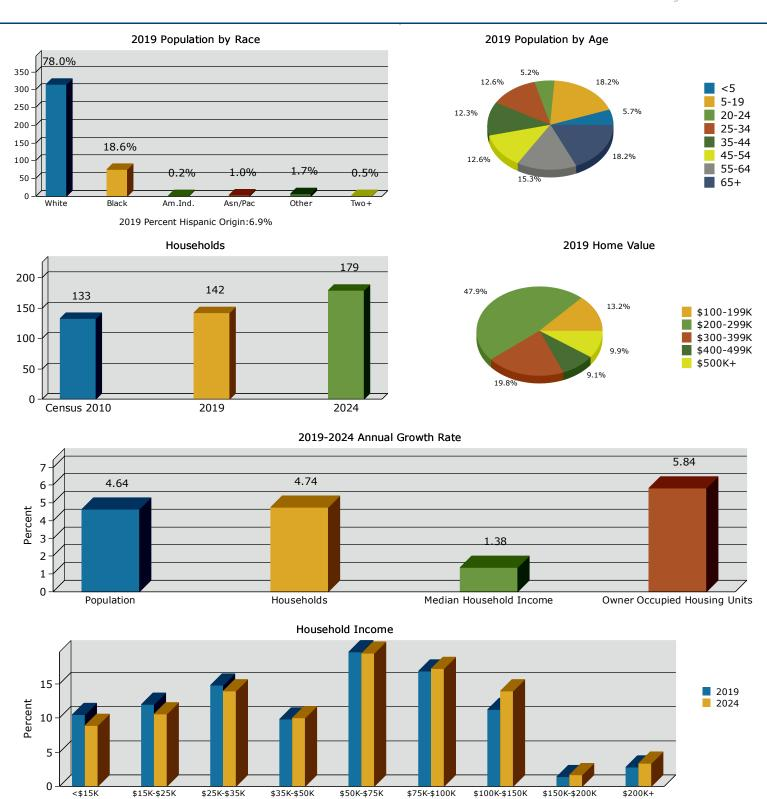


Graphic Profile

10480 CR-237, Oxford, Florida, 34484 Ring: 1 mile radius

Prepared by Esri

Latitude: 28.90951 Longitude: -82.10067



Source: U.S. Census Bureau, Census 2010 Summary File 1. Esri forecasts for 2019 and 2024.

©2019 Esri Page 1 of 3

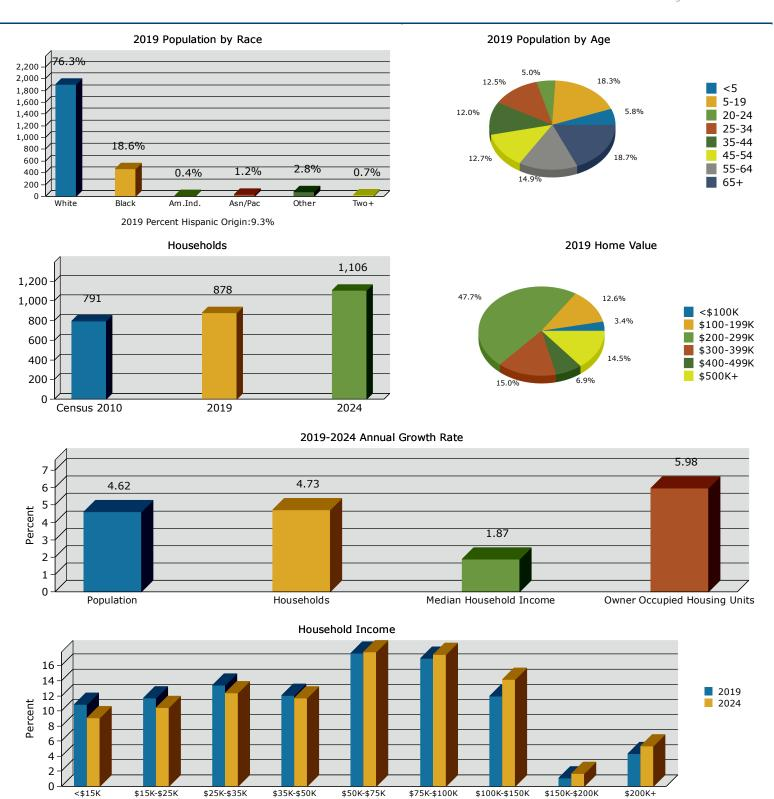


Graphic Profile

10480 CR-237, Oxford, Florida, 34484 Ring: 3 mile radius

Prepared by Esri

Latitude: 28.90951 Longitude: -82.10067



Source: U.S. Census Bureau, Census 2010 Summary File 1. Esri forecasts for 2019 and 2024.

©2019 Esri Page 2 of 3

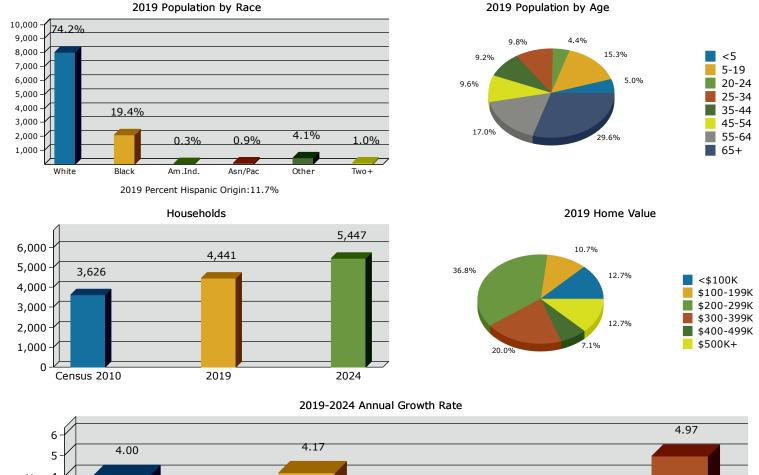


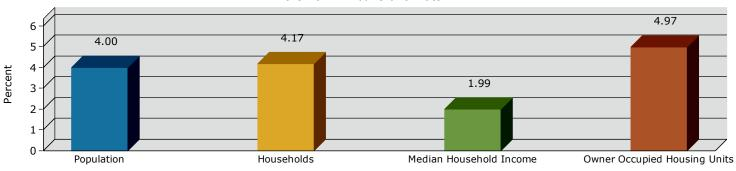
Graphic Profile

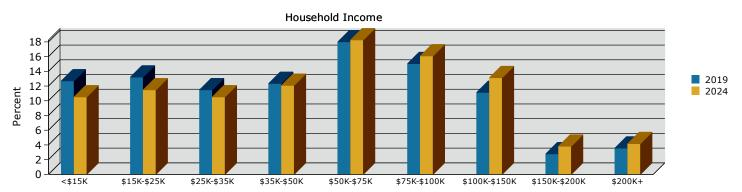
10480 CR-237, Oxford, Florida, 34484 Ring: 5 mile radius

Prepared by Esri

Latitude: 28.90951 Longitude: -82.10067







Source: U.S. Census Bureau, Census 2010 Summary File 1. Esri forecasts for 2019 and 2024.

©2019 Esri Page 3 of 3