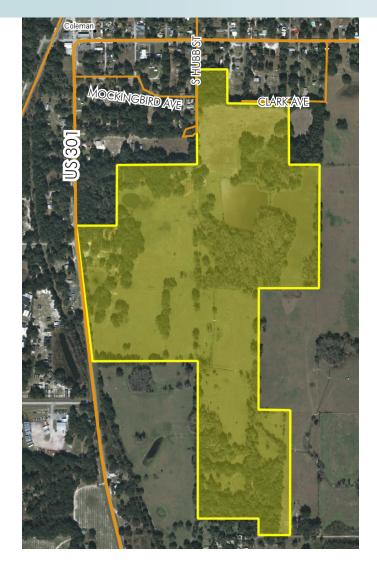
U.S. HIGHWAY 301

158± acres Sumter County, FL







LOCATION

Property is located between I-75 and the Florida Turnpike on the east side of U.S. Hwy 301 in central Sumter County.

SIZE

158± acres

PRICE

\$2,750,000 or \$17,405/acre

ZONING

 $35\pm$ acres in City of Coleman zoned Low Density Residential with 2 units per acre. $123\pm$ acres in Sumter County zoned 1 unit per 5 acres. Property could yield up to 100 residential units.

ROAD FRONTAGE

 $1,470\pm$ feet on east side of U. S. Hwy 301

336± feet on east side of Hubb Street 725± feet on south side of Clark Ave 425± feet on north side of Clark Ave

UTILITIES

Septic and well.

Offering subject to errors, omission, prior sale or withdrawal without notice.

— Commercial Real Estate Investments | Management | Brokerage | Development | Land -

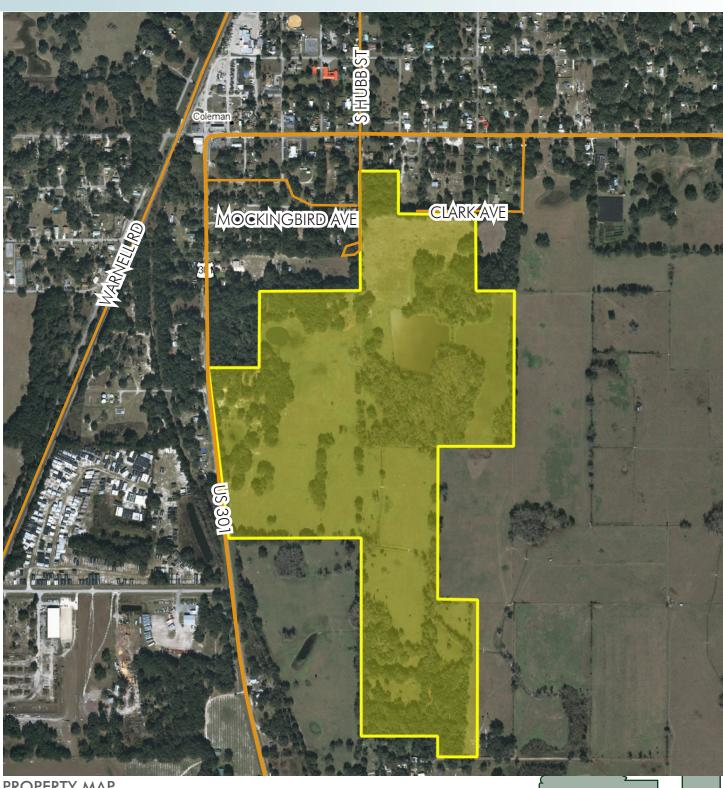


U.S. HIGHWAY 301

158± acres Sumter County, FL



Maury L. Carter & Associates, Inc.: Licensed Real Estate Broker



PROPERTY MAP

— Commercial Real Estate Investments | Management | Brokerage | Development | Land -

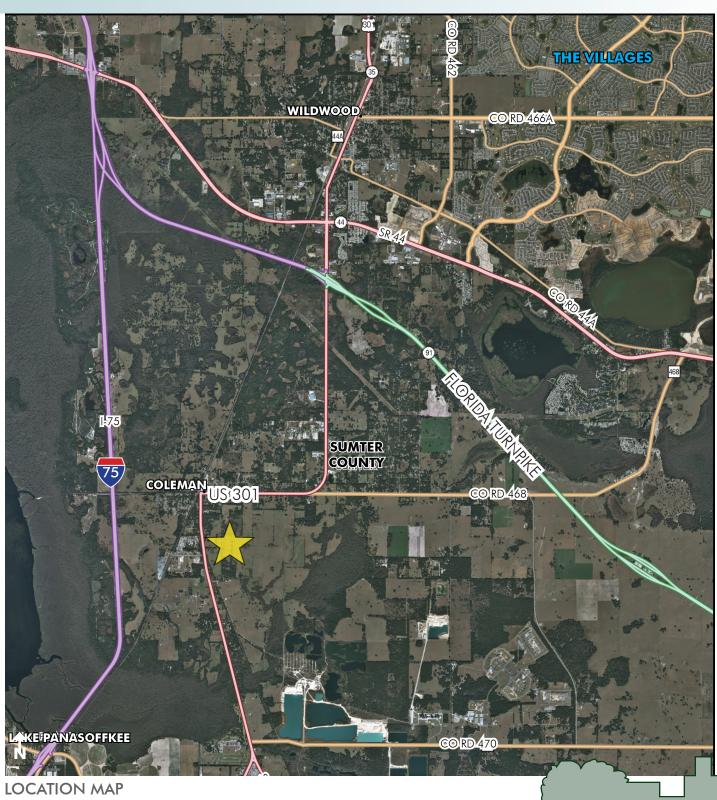
Maury L. Carter & Associates, Inc. 407-422-3144 | www.maurycarter.com

U.S. HIGHWAY 301

158± acres Sumter County, FL



Maury L. Carter & Associates, Inc.



— Commercial Real Estate Investments | Management | Brokerage | Development | Land -

Maury L. Carter & Associates, Inc. 407-422-3144 | www.maurycarter.com