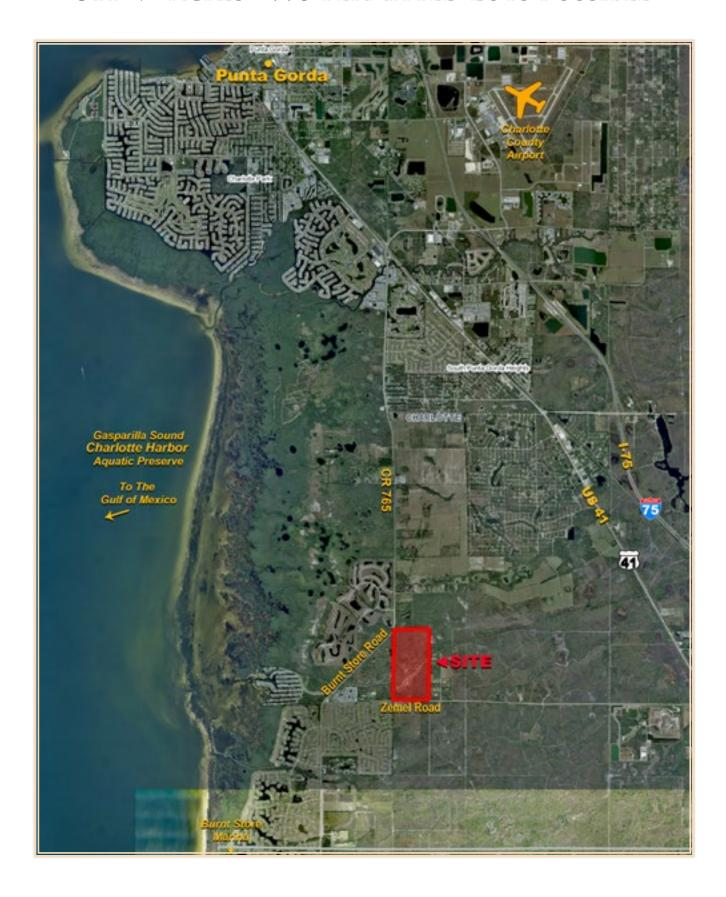
## **BURNT STORE ROAD ACREAGE**

Punta Gorda, FL • Charlotte County

## 311 +/- ACRES - 795 PERMITTED LOTS POSSIBLE





Parcel ID: 422321100001

#### **Driving Directions:**

- From Punta Gorda, go south on Burnt Store Road 6.7 miles to Zemel Road
- Go east on Zemel Road 1 mile
- Property will be on the left

The Burnt Store Road area is every boater's dream!

The Burnt Store Marina close by provides direct access to this boating wonderland.

Just south of Tampa, between Sarasota and Naples, it is the largest marina on Florida's west coast and one of the largest marinas in the state!

Less than 3 Miles to Charlotte Harbor 5 +/- Miles to Burnt Store Marina 8.5 +/- Miles to Punta Gorda 10 +/- Miles to the Gulf of Mexico via Boat 11 +/- Miles to City of Charlotte Harbor

#### **Demographics 5-10-15 Miles**

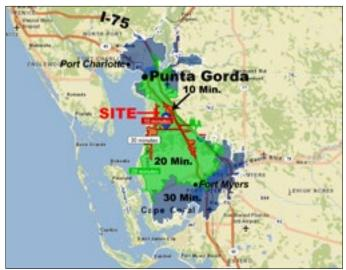


Demographics 5-10-15 Miles			
2013	5 Miles	10 Miles	15 Miles
Population	7,741	86,588	284,709
Households	3,587	36,836	120,712
Median Income	\$52,835	\$48,627	\$44,333

# Residential Development Opportunity in Desirable Area!

**Good Investment!** 

Drive Times 10-20-30 Min.



Only Thirty Minutes to Ft. Myers!

About 25 minutes to

Charlotte County Airport

#### **BURNT STORE ROAD ACREAGE**

Punta Gorda, FL • Charlotte County

The Burnt Store Road area is every boater's dream! Located on beautiful Charlotte Harbor and ranked one of the top ten places to sail by Sail Magazine, the basin is just 10 miles to the Gulf of Mexico. Charlotte Harbor is the second largest estuary in Florida, encompassing 270 square miles, yet it is one of the state's best kept secrets.

The Burnt Store Marina close by provides direct access to this boating wonderland. Just south of Tampa, between Sarasota and Naples, it is the largest marina on Florida's west coast and one of the largest marinas in the state. Burnt Store offers visitors limitless and unrivaled encounters on the water. Nature enthusiasts will love hiking to enjoy birds of almost every feather, turtles, and other local wildlife.

Acreage: 311 +/- acres

Permitted Lots: 795 permitted lots possible

Sale Price: \$2,999,000 Price per Acre: \$9,643 County: Charlotte

**Site Address:** 26000 Zemel Road, Punta Gorda, FL 33955 **Nearest Intersection:** Zemel Road & Burnt Store Road

Road Frontage: 2,640 +/- FT on Zemel Road

**Utilities & Water:** Potable water, reclaimed water, and public sewer are available at the corner of Burnt Store

Road and Zemel Road Uplands/Wetlands:

19.5 +/- acres of wetlands

• Remainder uplands

Infrastructure: None


#### Zoning/FLU:

- FLU: "Burnt Store Village Residential" & "Burnt Store Limited Development"
- Zoning: RE1
- With a Planned Development (PD), the northern section, which is "Village Residential," may be granted up to 5 units/acre, accomplished by utilizing Transfer Density Units (TDUs)
- The southern section, which is "Limited Development," may be granted up to 2 units/acre, accomplished by utilizing Transfer Density Units (TDUs)


CDD or HOA: None

Taxes: \$2,968.25 (property has Agricultural Exemption)











SREland.com/BurntStore

#### **BURNT STORE ROAD ACREAGE**

Punta Gorda, FL • Charlotte County 311 +/- ACRES



## Residential Development Opportunity in Desirable Area!

#### The Burnt Store Road Area is Every Boater's Dream!

Beaches, art, history museums, a variety of restaurants, fishing, golf, shopping, spas, sailing, snorkeling, and kayaking - they're all at your command in Charlotte Harbor & the Gulf Islands.

Fishing Charlotte Harbor & the Gulf Islands is internationally renowned as one of the world's top sport fishing destinations.

#### SREland.com/BurntStore



114 N. Tennessee Ave., 3rd Floor Lakeland, FL 33801 863.648.1528 - Main Office

P.O. Box 809, High Springs, FL 32655 18622 NW US 441 High Springs, FL 32643 SREland.com

#### David Hitchcock, ALC, CCIM

863.272.7155 • DavidH@SREland.com

#### **Bo Jahna**

863.800.0332 • BoJahna@SREland.com







