OFFICE: 504.414.0703 MOBILE: 504.339.2136

MATT EATON, CCIM · PARTNER MARTIN O. MILLER III, CCIM, SIOR · PARTNER

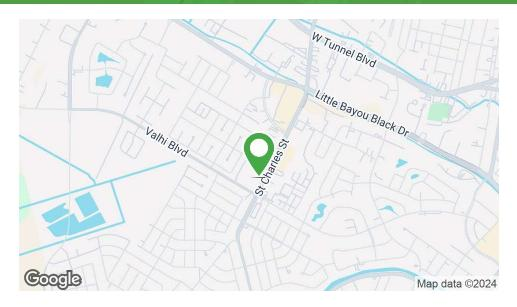
MOBILE: 504.616.5700 momiller@ccim.net



## PROPERTY DESCRIPTION

Located on the corner of St. Charles Street and Valhi Blvd., these outparcels are available for long-term ground lease or build to suit.

This property has great visibility/frontage for any retailer looking to be in one of the busiest centers in Houma.



## **OFFERING SUMMARY**

Lease Rate:	\$1.00 SF/yr (NNN)
Available SF:	16,000 - 45,000 SF

DEMOGRAPHICS	1 MILE	3 MILES	5 MILES
Total Households	3,136	15,454	23,362
Total Population	8,462	38,538	59,305
Average HH Income	\$125,958	\$92,677	\$91,786

LAND FOR LEASE

**PROPERTY SUMMARY** 





momiller@ccim.net



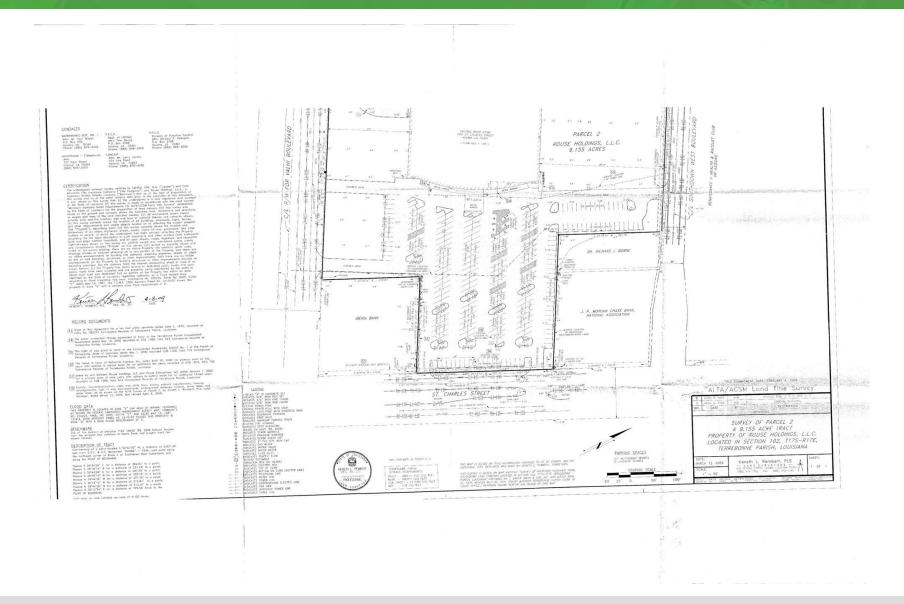
LAND FOR LEASE







MATT EATON, CCIM • PARTNER MARTIN O. MILLER III, CCIM, SIOR • PARTNER MOBILE: 504.616.5700 momiller@ccim.net



LAND FOR LEASE

**SURVEY** 



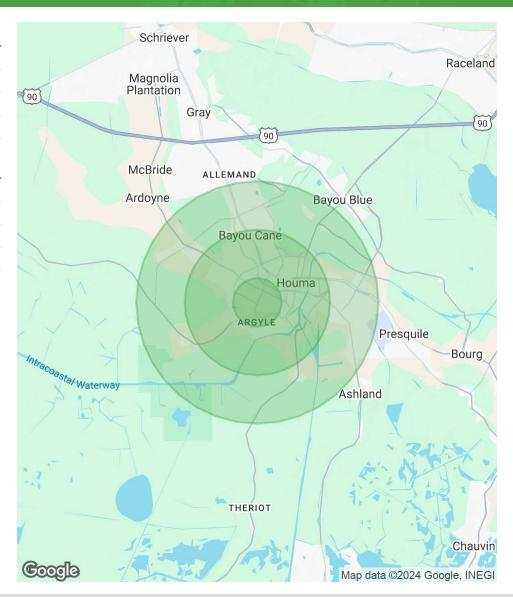


## ROUSE'S OUTPARCEL FOR LEASE OR BTS 1410 St. Charles St, Houma, LA 70360

POPULATION	1 MILE	3 MILES	5 MILES
Total Population	8,462	38,538	59,305
Average Age	41	40	40
Average Age (Male)	40	39	39
Average Age (Female)	42	41	41

HOUSEHOLDS & INCOME	1 MILE	3 MILES	5 MILES
Total Households	3,136	15,454	23,362
# of Persons per HH	2.7	2.5	2.5
Average HH Income	\$125,958	\$92,677	\$91,786
Average House Value	\$381,772	\$273,368	\$264,355

Demographics data derived from AlphaMap



LAND FOR LEASE

**DEMOGRAPHICS MAP & REPORT** 



