
# We know this land.



04 S. WILLOW AVENUE TAMPA, FL 33606 813.287.8787 <u>www.thedirtdog.com</u>

### **Property Description**



#### PROPERTY DESCRIPTION

Osowaw 14 is a 14-acre heavily wooded parcel in Aripeka (Hernando County). It has 560 feet of frontage on Osowaw Blvd, providing easy accessibility. The property is backs up to conservation land and has an estimated 8.75 acres of wetlands.

Water is to the property, while sewer is just 1.2 miles down Osowaw Blvd.

The property is zoned AG (Agriculture) with a future land use of Conservation. This makes it the perfect opportunity to build a private home or create a recreational retreat for outdoor activities. This unique property presents an excellent opportunity for those looking to invest in a natural and versatile setting.

#### **LOCATION DESCRIPTION**

The property is located on Osowaw Boulevard (County Road 595) in Aripeka in southern Hernando County. Aripeka is a peaceful, historic town on Florida's Nature Coast, nestled between the Gulf of Mexico, marshes, and natural springs. The town's tranquil, laid-back atmosphere is reflected in its scenic streets, where fishing from bridges and enjoying the surrounding natural beauty are common activities.

The site is two miles away from US Highway 19, where local shops, medical, and restaurants are located. Given its close proximity to the highway, it is commutable to nearby cities: Weeki Wachee (12 minutes), Spring Hill (20 minutes), Brooksville (35 minutes), Tarpon Springs (40 minutes), Homosassa (40 minutes), Crystal River (50 minutes), and Tampa (1 hour). In addition, the property can easily access nearby recreational destinations, including Weeki Wachee Preserve, SunWest Park, Pine Island Park, and Cabot Citrus Farms.

#### SIZE

14 acres

#### **ZONING AND FUTURE LAND USE**

Zoning: AG (Agriculture)
Future Land Use: Conservation

#### **PRICING**

\$200,000



### **Aerial**





### **Additional Photos**



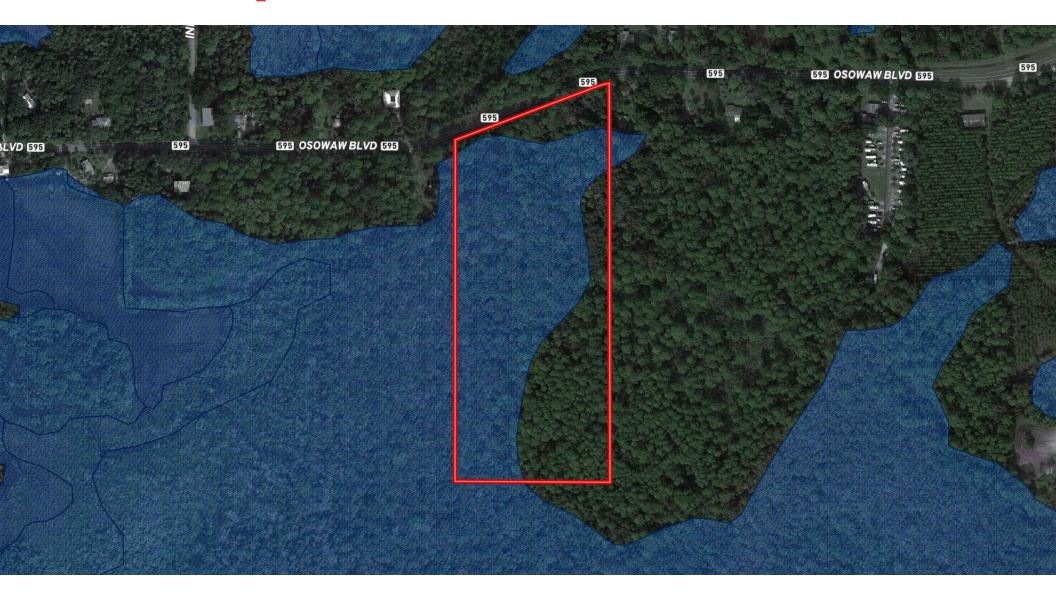








# Wetlands Map

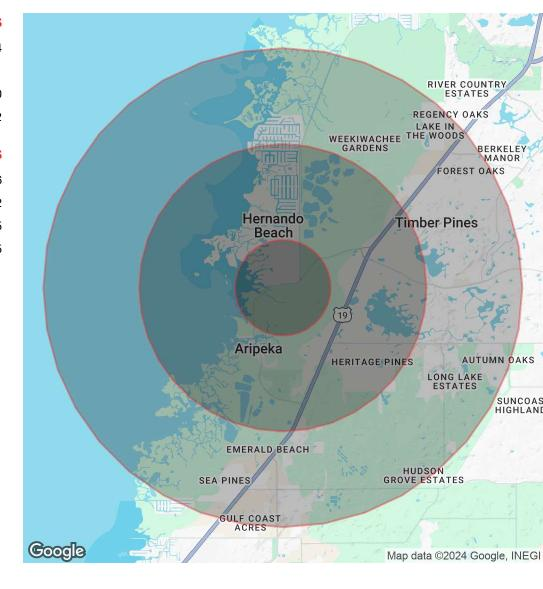




### Demographics Map & Report

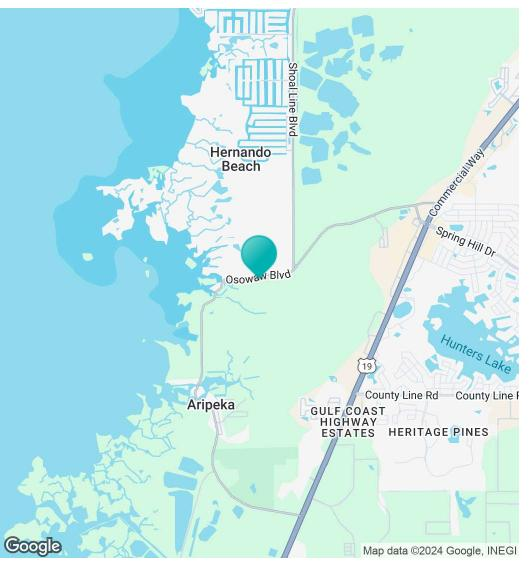
POPULATION	1 MILE	3 MILES	5 MILES
Total Population	308	14,495	44,964
Average Age	55	53	51
Average Age (Male)	56	52	50
Average Age (Female)	55	53	52
HOUSEHOLDS & INCOME	1 MILE	3 MILES	5 MILES
Total Households	151	6,542	20,156
# of Persons per HH	2	2.2	2.2
Average HH Income	\$95,120	\$69,917	\$69,075
Average House Value	\$336,976	\$280,135	\$263,365

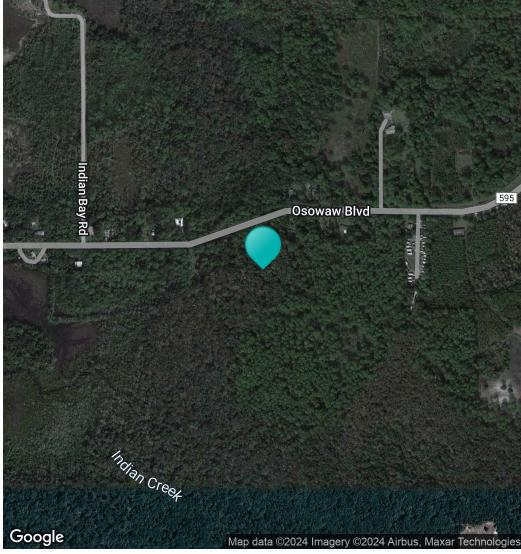
Demographics data derived from AlphaMap





# **Location Maps**







### Confidentiality & Disclaimer

All materials and information received or derived from Eshenbaugh Land Company, LLC its directors, officers, agents, advisors, affiliates and/or any third party sources are provided without representation or warranty as to completeness, veracity, or accuracy, condition of the property, compliance or lack of compliance with applicable governmental requirements, developability or suitability, financial performance of the property, projected financial performance of the property for any party's intended use or any and all other matters.

Neither Eshenbaugh Land Company, LLC its directors, officers, agents, advisors, or affiliates makes any representation or warranty, express or implied, as to accuracy or completeness of the any materials or information provided, derived, or received. Materials and information from any source, whether written or verbal, that may be furnished for review are not a substitute for a party's active conduct of its own due diligence to determine these and other matters of significance to such party. Eshenbaugh Land Company, LLC will not investigate or verify any such matters or conduct due diligence for a party unless otherwise agreed in writing. EACH PARTY SHALL CONDUCT ITS OWN INDEPENDENT INVESTIGATION AND DUE DILIGENCE.

Any party contemplating or under contract or in escrow for a transaction is urged to verify all information and to conduct their own inspections and investigations including through appropriate third party independent professionals selected by such party. All financial data should be verified by the party including by obtaining and reading applicable documents and reports and consulting appropriate independent professionals. Eshenbaugh Land Company, LLC makes no warranties and/or representations

regarding the veracity, completeness, or relevance of any financial data or assumptions. Eshenbaugh Land Company, LLC does not serve as a financial advisor to any party regarding any proposed transaction. All data and assumptions regarding financial performance, including that used for financial modeling purposes, may differ from actual data or performance. Any estimates of market rents and/or projected rents that may be provided to a party do not necessarily mean that rents can be established at or increased to that level. Parties must evaluate any applicable contractual and governmental limitations as well as market conditions, vacancy factors and other issues in order to determine rents from or for the property.

Legal questions should be discussed by the party with an attorney. Tax questions should be discussed by the party with a certified public accountant or tax attorney. Title questions should be discussed by the party with a title officer or attorney. Questions regarding the condition of the property and whether the property complies with applicable governmental requirements should be discussed by the party with appropriate engineers, architects, contractors, other consultants and governmental agencies. All properties and services are marketed by Eshenbaugh Land Company, LLC in compliance with all applicable fair housing and equal opportunity laws.

Eshenbaugh Land Company is a licensed real estate brokerage firm in Florida and William A. Eshenbaugh is the broker of record.

