

Table of Contents

5

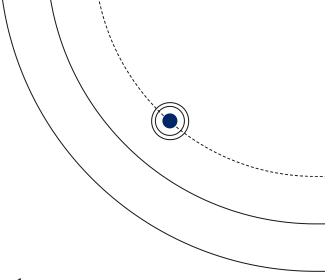
Industrial & Workforce Map

Central Florida Intermodal

Demographics Map & Report

Market Area Map

Trade Area Map



	PROPERTY & LOCATION INFORMATION		18	ADVISOR BIOS	
				Advisor Biography	19
	Property Summary	6		Full Bleed Photo	20
	Additional Photos	7			
	Land Use Map	8			
	Central Polk Parkway/State Road (SR) 570B	9			
	CENTRAL POLK PARKWAY	10			
	Location Maps	11			
	Aerial Map	12			

13

14 15

16

17



DISCLAIMER

The material contained in this Offering Memorandum is furnished solely for the purpose of considering the purchase of the property within and is not to be used for any other purpose. This information should not, under any circumstances, be photocopied or disclosed to any third party without the written consent of the SVN® Advisor or Property Owner, or used for any purpose whatsoever other than to evaluate the possible purchase of the Property.

The only party authorized to represent the Owner in connection with the sale of the Property is the SVN Advisor listed in this proposal, and no other person is authorized by the Owner to provide any information or to make any representations other than contained in this Offering Memorandum. If the person receiving these materials does not choose to pursue a purchase of the Property, this Offering Memorandum must be returned to the SVN Advisor.

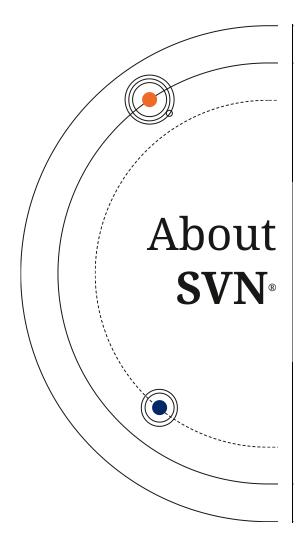
Neither the SVN Advisor nor the Owner make any representation or warranty, express or implied, as to the accuracy or completeness of the information contained herein, and nothing contained herein is or shall be relied upon as a promise or representation as to the future representation of the Property. This Offering Memorandum may include certain statements and estimates with respect to the Property. These Assumptions may or may not be proven to be correct, and there can be no assurance that such estimates will be achieved. Further, the SVN Advisor and the Owner disclaim any and all liability for representations or warranties, expressed or implied, contained in or omitted from this Offering Memorandum, or any other written or oral communication transmitted or made available to the recipient. The recipient shall be entitled to rely solely on those representations and warranties that may be made to it in any final, fully executed and delivered Real Estate Purchase Agreement between it and Owner.

The information contained herein is subject to change without notice and the recipient of these materials shall not look to Owner or the SVN Advisor nor any of their officers, employees, representatives, independent contractors or affiliates, for the accuracy or completeness thereof. Recipients of this Offering Brochure are advised and encouraged to conduct their own comprehensive review and analysis of the Property.

This Offering Memorandum is a solicitation of interest only and is not an offer to sell the Property. The Owner expressly reserves the right, at its sole discretion, to reject any or all expressions of interest to purchase the Property and expressly reserves the right, at its sole discretion, to terminate negotiations with any entity, for any reason, at any time with or without notice. The Owner shall have no legal commitment or obligation to any entity reviewing the Offering Memorandum or making an offer to purchase the Property unless and until the Owner executes and delivers a signed Real Estate Purchase Agreement on terms acceptable to Owner, in Owner's sole discretion. By submitting an offer, a prospective purchaser will be deemed to have acknowledged the foregoing and agreed to release the Owner and the SVN Advisor from any liability with respect thereto.

To the extent Owner or any agent of Owner corresponds with any prospective purchaser, any prospective purchaser should not rely on any such correspondence or statements as binding Owner. Only a fully executed Real Estate Purchase Agreement shall bind the property and each prospective purchaser proceeds at its own risk.

ABOUT SVN



The SVN® brand was founded in 1987 out of a desire to improve the commercial real estate industry for all stakeholders through cooperation and organized competition.

The SVN organization is comprised of over 2,000 Advisors and staff in over 200 offices across the globe. Expanded geographic coverage and amplified outreach to traditional, cross-market and emerging owners and tenants is how we differentiate ourselves from the competition. Our proactive promotion of properties and fee sharing with the entire commercial real estate industry is our way of putting clients' needs first. This is our unique Shared Value Network® and just one of the many ways that SVN Advisors create amazing value with our clients, colleagues, and communities.

Our robust global platform, combined with the entrepreneurial drive of our business owners and their dedicated SVN Advisors, assures representation that creates maximum value for our clients.

This is the SVN Difference.

svn.com 185 Devonshire St, M102 Boston, MA 02110
©2024 SVN International Corp. All Rights Reserved. SVN* and the SVN COMMERCIAL REAL ESTATE ADVISORS*

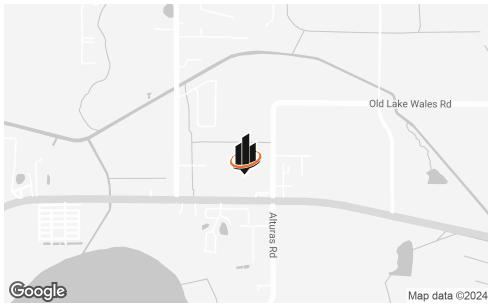
Logos are registered service marks of SVN International Corp. All SVN* offices are independently owned and operated





PROPERTY SUMMARY





OFFERING SUMMARY

SALE PRICE:	\$1,500,000		
LOT SIZE:	11.46 ± Acres		
PRICE / ACRE:	\$130,890		
FLU:	Industrial & Residential Suburban**		
UTILITIES:	Well and Septic		
APN:	26293300000032080, 26293300000032070		

PROPERTY OVERVIEW

This 11.46-acre property, located in the East Bartow Market, holds significant potential as it is designated for future industrial land use. With frontage on both Highway 60 and Old Bartow Lake Wales Rd, the property benefits from prime positioning. Furthermore, its proximity to the future Central Polk Parkway extension, where it will connect with Highway 60, and its location just south of the 7 million SF Central Florida Intermodal Logistics Center, make it an appealing opportunity.

** Seller is submitting an application through the county to possibly change the FLU on the north parcel to also fall under industrial use.

ADDITIONAL PHOTOS





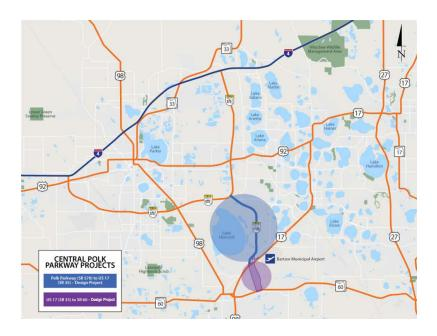
LAND USE MAP

April 23, 2024

Polk County - GIS Viewer v.1 GIS Viewer v.1 262933000000031090 262933000000013090 262933000000011020 262933000000031070 262933000000013070 Legend 262933000000013040 Land Use and Zoning 262933000000031030 Future Land Use 2030 262933000000013080 000033040 ■ MU 262933000000031040 IAC RSX CITY 262933000000013110 00000033020 LAKES 262933000000031060 CC - Convenience Center 000034070 NAC - Neighborhood Activity Center PALMER RD CAC - Comunity Activity Center 262933000000032080 TC - Town Center 00000034040 RAC - Regional Activity Center 262933691500003010 HIC - High-Impact Commercial Centers OUR NECK OF THE WOODS TCC - Tourism Commercial Centers 000034030 LCC - Linear Commercial Corridor CE - Commercial Enclave ARRX OC - Office Center EC - Employment Center 262933691500003061 CHEROKEE BPC-1 - Business Park Center 629330000000032070 AVE INDX BPC-2 Business Park Center IND - Industrial PI - Professional Institutional Map Dissigner THE DATA, INFORMATION, AND OTHER CONTENT OF THIS MAP IS OFFERED AS-01" WITH NO CLAIM REPRESENTATION, GUARANTEE, OR OFFERED AS-01" WITH NO CLAIM REPRESENTATION, GUARANTEE, OR OFFERENCES, THIS MAR IS NOT A LEGAL, COCUMENT, ENGINEERING EXPORT, OR SURVEY INSTRUMENT, AND IT IS NOT TO BE USED FOR THE DESIGN OR CONSTRUCTION OF ANY SULLIMO, DEVELOPMENT, OR OTHER MARPIOLEMENT. THE MAR EXCIPIENT AS THE BURGERY OF MAP AND ITS FITNESS OR APPROPRIATE HES FOR THE RECIPIENT'S OWN RISK, AND EVENT OR CRUMENT OF WORK OF THE PROPIENT'S WINTERSON, THE STANDARD OF THE STANDARD ON THE PROPIENT'S WINTERSON OF WHETHER DIRECT, INDEPCT, INDEPCTING ARIBOD OF THE OWN OF THIS WAY USE OR RELIANCE UPON THE OWNS BURGERY SHOULD SEED OF THE PROPIENT OR OWN SECURITIES, SPECIAL EXEMPLARY PUNITY OR OTHERWISE, ARIBINS OUT OF OR RESULTING FROM ANY USE OR RELIANCE UPON RECARDLESS OF BANGE WAS INCUSINED OR GAURSED, WINTER RECARDLESS OF BANGE WAS INCUSINED. PM - Phosphate Mining GAE DENIA HWY 60 E LR - Lesuire/Recreation HWY 60 E HWY 60 F INST-1 - Institutional INST-2 - Institutional SON THOMAS JEFFERSON CIR E ROS - Recreation Open Space 262933691500014010 PRESV - Preservation CORE - CARMP Core CITY RCC - Rural Cluster Center (Non-Residential) RCC-R - Rural Cluster Center (Residential) RS - Residential Suburban 0.12 mi 262933000000041130 RL-1 - Residential Low CITRUS AVE

RL-2 - Residential Low

CENTRAL POLK PARKWAY/STATE ROAD (SR-570B)



PROJECT DESCRIPTION

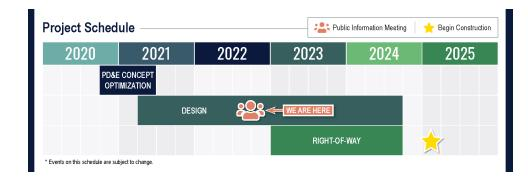
Florida's Turnpike Enterprise is constructing Central Polk Parkway/State Road (SR) 570B, a new, four-lane (two lanes in each direction) tolled roadway. This new stretch of roadway will begin at Polk Parkway/SR 570 and Winter Lake Road/SR 540 and extend approximately 6.5 miles to US 17/SR 35. Central Polk Parkway will serve future traffic needs by accommodating population growth in Polk County, providing a more direct route for north and south commuter and truck traffic, as well as expanding emergency evacuation options.

Benefits from this project include:

- Increasing roadway capacity for commuters and travelers in West Central Florida
- Reducing congestion and improving connectivity by providing a more direct route from US 17/SR 35 to Winter Lake Road/SR 540, Polk Parkway, and Interstate 4
- Delivering a more resilient facility by using pavement materials designed to help rainwater drain off the roadway quickly
- Enhancing safety by installing skid resistant pavement on travel lane surfaces to improve vehicle braking and reduce road noise
- Providing additional safety measures by installing:
 - o New guardrails meeting the latest height requirements
 - o Wrong-way driver detection technology at all interchange exit ramps to monitor, detect, and deter wrong-way drivers
 - o Highly reflective signage and pavement markings to improve visibility in all lighting and weather conditions

CENTRAL POLK PARKWAY (SR-570B) FROM US-17 (SR-35) TO SR-60

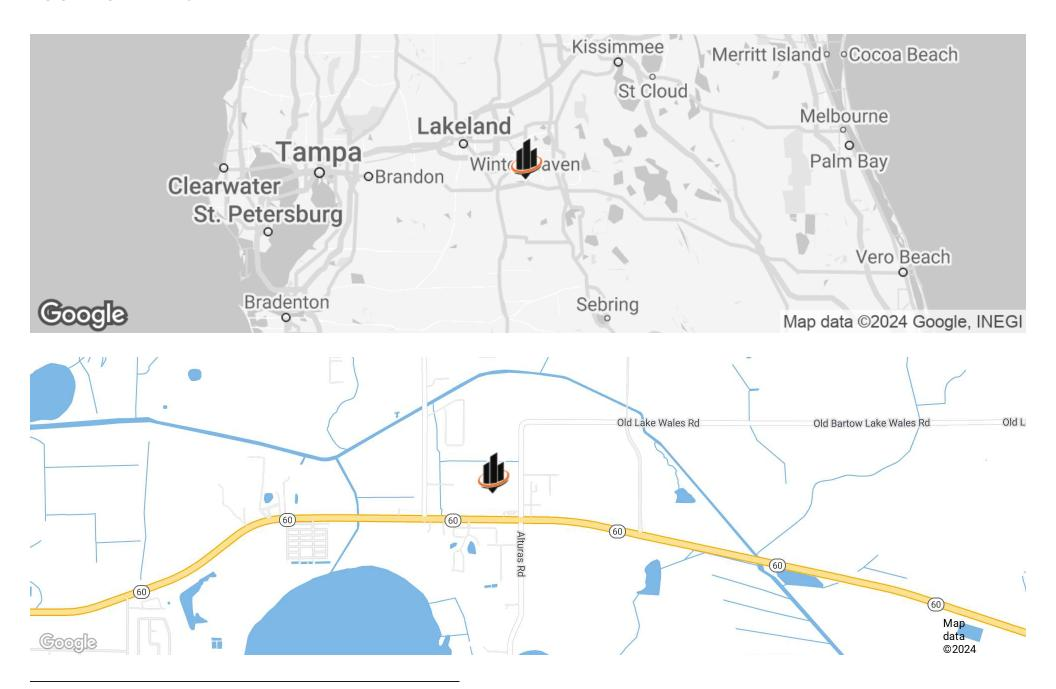




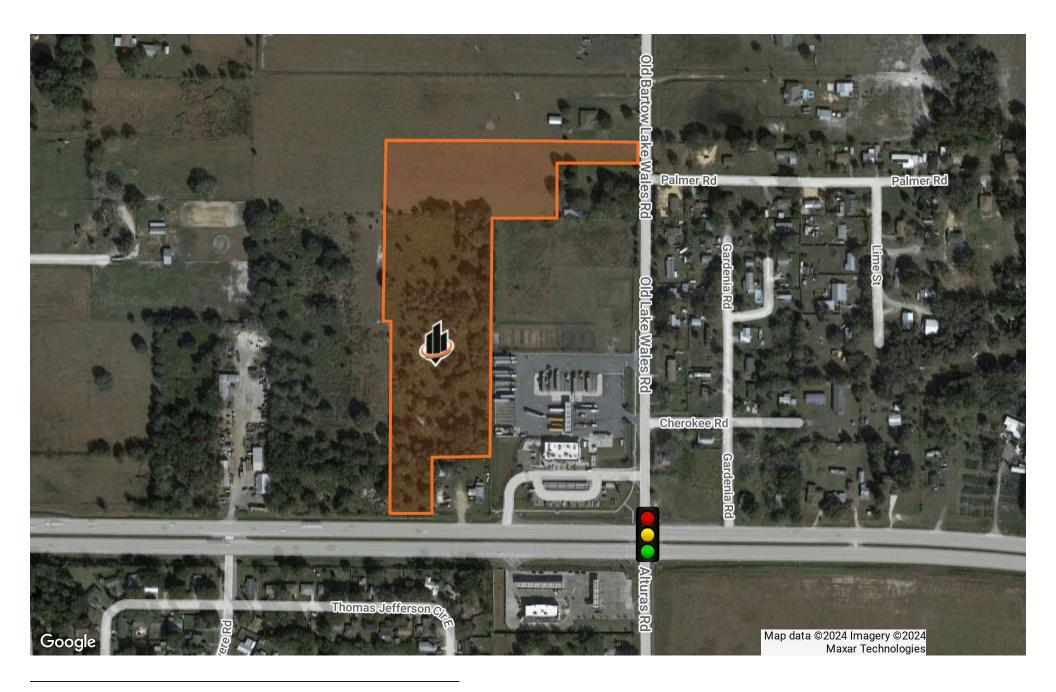
PROJECT OVERVIEW

The Florida Department of Transportation (FDOT) Florida's Turnpike Enterprise (FTE) is planning to construct improvements that are designed to accommodate traffic capacity on the Central Polk Parkway and interchanges to meet anticipated traffic demand. These improvements include a new four-lane, limited access toll road with an interchange at US 17, an intersection at SR 60, and a multiuse trail adjacent to the new roadway. This extension of the Central Polk Parkway will connect to the section of the Central Polk Parkway project to the north scheduled to begin construction in early 2023, providing a direct connection to I-4 via the Polk Parkway (SR 570).

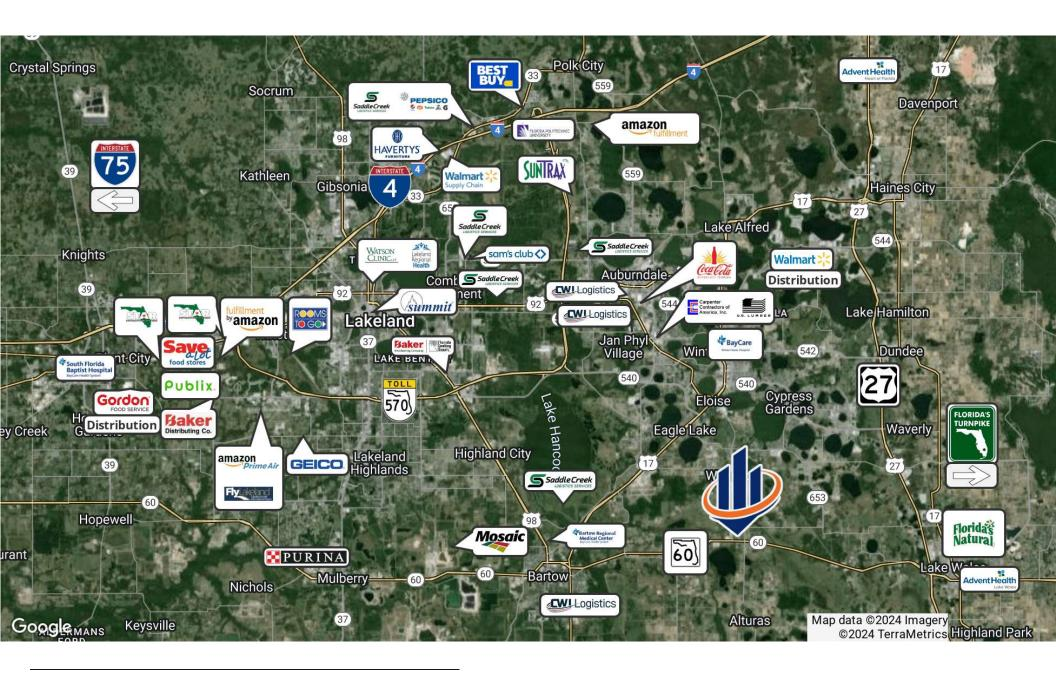
LOCATION MAPS



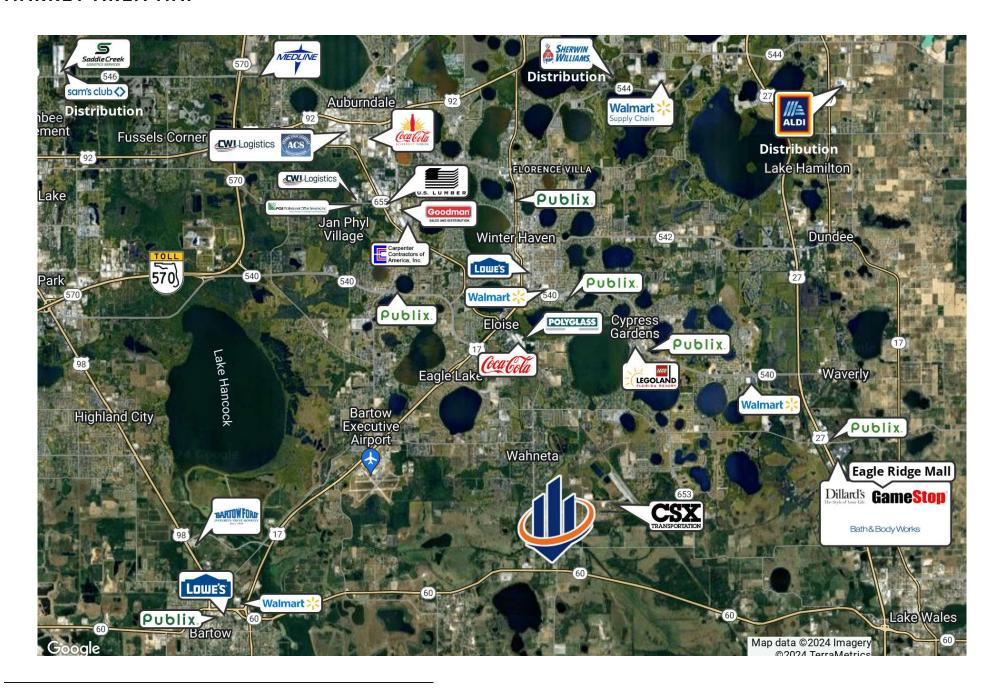
AERIAL MAP



INDUSTRIAL & WORKFORCE MAP



MARKET AREA MAP



TRADE AREA MAP



CENTRAL FLORIDA INTERMODAL



CENTRAL FLORIDA INTEGRATED LOGISTICS PARK

The 930-acre Central Florida Intermodal Logistics Center in Winter Haven has been sold to Phoenix-based Tratt Properties LLC, principal Jonathan Tratt told the Tampa Bay Business Journal. The property, home to a 400,000-square-foot warehouse recently purchased by Coca-Cola Florida, offers rail access serviced by CSX Corp. and is entitled for up to 8 million square feet of development.

That warehouse — and the ones that will follow — will be major job creators for Winter Haven, said Bruce Lyon, president of the Winter Haven Economic Development Council. The park is fully entitled and shovel ready, and construction on a new warehouse site could be underway within 30 days, Lyon said.

(Tampa Bay Business Journal - May 18, 2021)

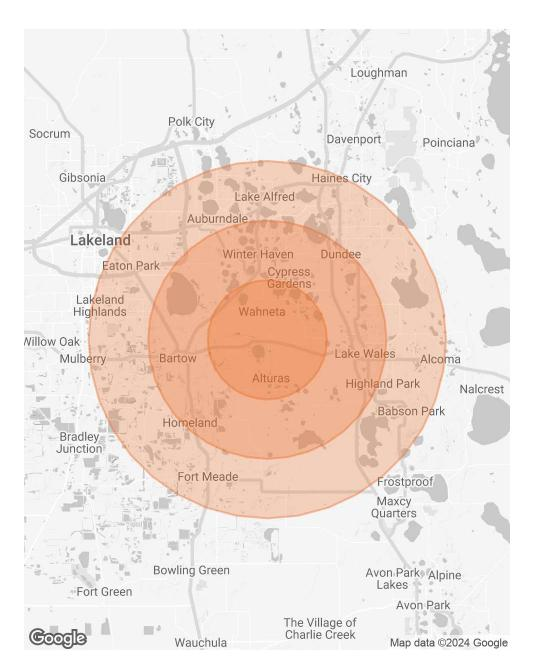
DEMOGRAPHICS MAP & REPORT

POPULATION	5 MILES	10 MILES	15 MILES
TOTAL POPULATION	27,244	163,895	333,916
AVERAGE AGE	42.0	41.4	41.3
AVERAGE AGE (MALE)	41.1	40.3	40.1
AVERAGE AGE (FEMALE)	43.2	42.6	42.5

HOUSEHOLDS & INCOME 5 MILES 10 MILES 15 MILES

TOTAL HOUSEHOLDS	10,654	67,742	139,409
# OF PERSONS PER HH	2.6	2.4	2.4
AVERAGE HH INCOME	\$61,189	\$55,177	\$58,296
AVERAGE HOUSE VALUE	\$185,093	\$156,040	\$157,069

2020 American Community Survey (ACS)





ADVISOR BIOGRAPHY



DAVID HUNGERFORD, CCIM

Senior Advisor

david.hungerford@svn.com

Direct: 877.518.5263 x347 | Cell: 863.660.3138

PROFESSIONAL BACKGROUND

David Hungerford, MBA, CCIM is a Senior Advisor at SVN | Saunders Ralston Dantzler Real Estate in Lakeland, Florida.

The firm serves as the premier commercial services provider of Central Florida. Throughout his career, David has closed on more than \$170 million across nearly all types of commercial properties and development land. Using dynamic strategic analysis, he is an expert in site selection and site-in-search of user analysis. David is the mapping and GIS specialist within the firm and formerly served as the firm's Director of Research.

David previously worked in his family-owned business, Hungerford & Associates, as a financial advisor. Prior to becoming a financial advisor, he served as the company's marketing director.

David graduated Cum Laude from Florida State University in Tallahassee, FL. He obtained a Bachelor of Science degree in real estate, a Bachelor of Science degree in finance, and a minor in Italian studies/language. While at FSU, he was an active member of the Florida State University Real Estate Society. David would later graduate with his Master's in Business Administration from Florida Southern College in Lakeland, FL where he was admitted into Beta Gamma Sigma and admitted as an adjunct real estate instructor. David is a CCIM (Certified Commercial Investment Member) designee and serves on the executive board for the CCIM Florida West Coast District. He has experience as an expert witness in all subjects of property valuation and leasing.

David is a member of the Lakeland Association of Realtors® and has served on its Board of Directors and finance committee. He is also an active member of The International Council of Shopping Centers (ICSC). David is married and lives with his wife Aimee and children Eliana and Ezra on a small farm in Lakeland, FL. They are proud members of Access Church.

David specializes in:

- Development Properties
- Commercial Properties
- Site Selection
- Real Estate Analytics



For more information visit www.SVNsaunders.com

HEADQUARTERS

1723 Bartow Rd Lakeland, FL 33801 863 648 1528

ORLANDO

605 E Robinson Street, Suite 410 Orlando, Florida 32801 386 438 5896

NORTH FLORIDA

356 NW Lake City Avenue Lake City, Florida 32055 352 364 0070

GEORGIA

203 E Monroe Street Thomasville, Georgia 31792 229.299.8600

©2024 Saunders Raiston Dantzier Real Estate, All SVN* Offices Independently Owned and Operated SVN | Saunders Raiston Dantzier Real Estate is a full-service land and commercial real estate brokerage representing buyers, sellers, investors, institutions, and landowners since 1996. We are recognized nationally as an authority on all types of land, including agriculture, ranch, recreation, and residential development. Our commercial real estate services include property management, leasing and tenant representation, valuation, business brokerage, and advisory and counseling services for office, retail, industrial, and multifamily properties. Our firm also features an auction company, a forestry division, international partnerships, and extensive expertise in conservation easements. Located in Florida, Georgia, and Alabama, we provide proven leadership and collaborative expertise backed by the strength of the SVN* global platform.

























