# **EXECUTIVE SUMMARY**

• 205 S Wickham Rd Melbourne, FL 32904



#### **OFFERING SUMMARY**

Available SF: 4,600 SF

**Lease Rate:** \$16.00 SF/yr (Gross)

Lot Size: 1.0 Acres

Year Built: 1979

**Building Size:** 7,450 SF

Zoning: MI

#### **PROPERTY OVERVIEW**

Flex space available on Wickham Rd. Warehouse with large fenced yard

One dock high ramp

Space is connected to the popular Apna Bazaar Grocery

#### **LOCATION OVERVIEW**


Just north of the Ellis Rd/Wickham Rd Intersection

Close to I-95 and the Airport

Great Central Brevard County Location

# **ADDITIONAL PHOTOS**

• 205 S Wickham Rd Melbourne, FL 32904









President | Broker 321.722.0707 X13 jeff@teamlbr.com

#### MIKE MOSS, SIOR

Principal | Industrial Team Director 321.543.2498 mike@teamlbr.com

Lightle Beckner Robison, Inc.

321.722.0707 • teamlbr.com 70 W. Hibiscus Blvd., Melbourne, FL 32901

# **ADDITIONAL PHOTOS**

• 205 S Wickham Rd Melbourne, FL 32904







JEFFERY T. ROBISON, CCIM

President | Broker 321.722.0707 X13 jeff@teamlbr.com MIKE MOSS, SIOR


Principal | Industrial Team Director 321.543.2498 mike@teamlbr.com

Lightle Beckner Robison, Inc.

321.722.0707 • teamlbr.com 70 W. Hibiscus Blvd., Melbourne, FL 32901

### **LOCATION MAP**

• 205 S Wickham Rd Melbourne, FL 32904



President | Broker 321.722.0707 X13 jeff@teamlbr.com MIKE MOSS, SIOR

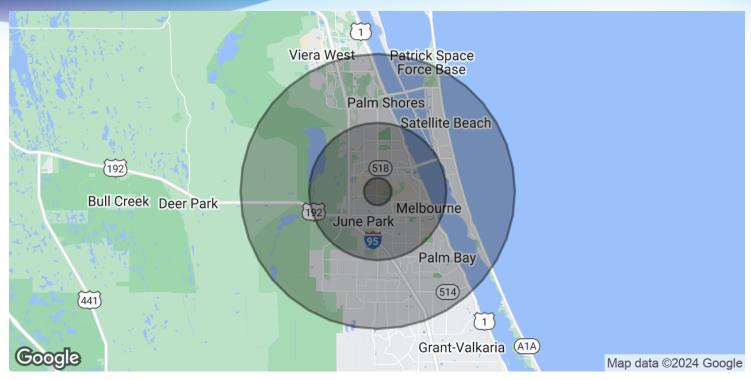
Principal | Industrial Team Director 321.543.2498 mike@teamlbr.com

Lightle Beckner Robison, Inc.

321.722.0707 • teamlbr.com 70 W. Hibiscus Blvd., Melbourne, FL 32901

# **DEMOGRAPHICS MAP & REPORT**

• 205 S Wickham Rd Melbourne, FL 32904



POPULATION	I MILE	5 MILES	10 MILES
Total Population	3,055	109,841	289,850
Average Age	42.2	43.0	45.3
Average Age (Male)	40.4	40.6	43.2
Average Age (Female)	49.3	45.3	46.8
HOUSEHOLDS & INCOME	I MILE	5 MILES	10 MILES
Total Households	1,427	48,982	127,921
# of Persons per HH	2.1	2.2	2.3
Average HH Income	\$64,950	\$63,719	\$71,209
Average House Value	\$177,033	\$202,394	\$231,196

<sup>\*</sup> Demographic data derived from 2020 ACS - US Census