We know this land.





The Dirt Dog J

304 S. WILLOW AVENUE

TAMPA, FL 33606

813.287.8787

www.thedirtdog.com

Property Description

PROPERTY DESCRIPTION

The property consists of 13 single family lots located in Fruitland Park, FL. The lots are located in Lake Myrtle Breezes subdivision which is a small, custom home community consisting of 32 lots. Water is available and septic is required. Great opportunity for custom homes in an established neighborhood.

PROPERTY SIZE

The property consists of 13 single family residential lots ranging from 0.59 - 0.33 acres

ZONING

R-4

PARCEL ID

See next Page for Parcel ID's

PRICE

\$1,300,000

BROKER CONTACT INFO

Chris Bowers, CCIM Senior Broker Associate 813.287.8787 x8 chris@thedirtdog.com

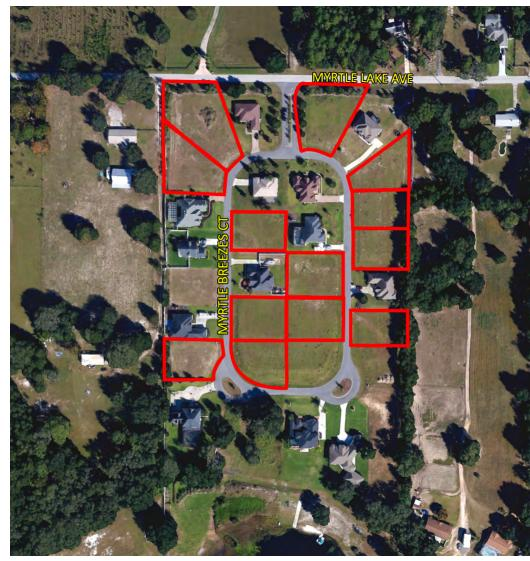


The Dirt Dog

Land Lots

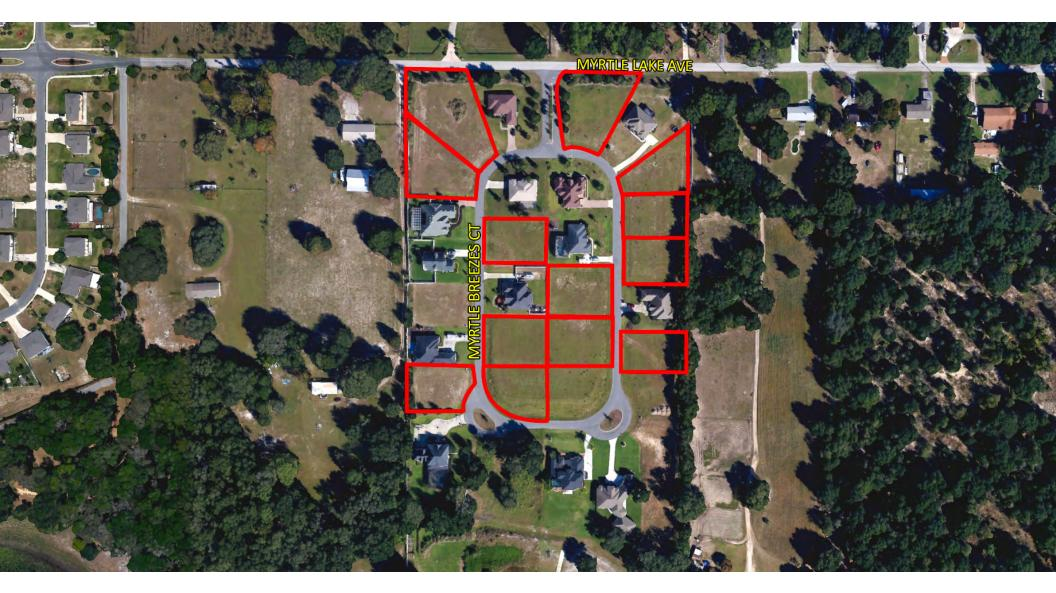
OF LOTS 13 | TOTAL LOT SIZE - | TOTAL LOT PRICE - | BEST USE -

LOT #	ADDRESS	APN	SIZE
1	1004 MYRTLE BREEZES CT FRUITLAND PARK FL, 34731	08-19-24-1200-000-00300	0.442 Acres
2	1002 MYRTLE BREEZES CT FRUITLAND PARK FL, 34731	08-19-24-1200-000-00200	0.589 Acres
3	1001 MYRTLE BREEZES CT FRUITLAND PARK FL, 34731	08-19-24-1200-000-02200	0.416 Acres
4	1005 MYRTLE BREEZES CT FRUITLAND PARK FL, 34731	08-19-24-1200-000-02000	0.454 Acres
5	1007 MYRTLE BREEZES CT FRUITLAND PARK FL, 34731	08-19-24-1200-000-01900	0.341 Acres
6	1009 MYRTLE BREEZES CT FRUITLAND PARK FL, 34731	08-19-24-1200-000-01800	0.339 Acres
7	1114 MYRTLE BREEZES CT FRUITLAND PARK FL, 34731	08-19-24-1200-000-01600	0.334 Acres
8	1114 MYRTLE BREEZES CT FRUITLAND PARK FL, 34731	08-19-24-1200-000-02900	0.342 Acres
9	1115 MYRTLE BREEZES CT FRUITLAND PARK FL, 34731	08-19-24-1200-000-02600	0.346 Acres
10	1117 MYRTLE BREEZES CT FRUITLAND PARK FL, 34731	08-19-24-1200-000-02700	0.367 Acres
11	1112 MYRTLE BREEZES CT FRUITLAND PARK FL, 34731	08-19-24-1200-000-03000	0.341 Acres
12	1013 MYRTLE BREEZES CT FRUITLAND PARK FL, 34731	08-19-24-1200-000-02400	0.342 Acres
13	1104 MYRTLE BREEZES CT FRUITLAND PARK FL, 34731	08-19-24-1200-000-00800	0.334 Acres





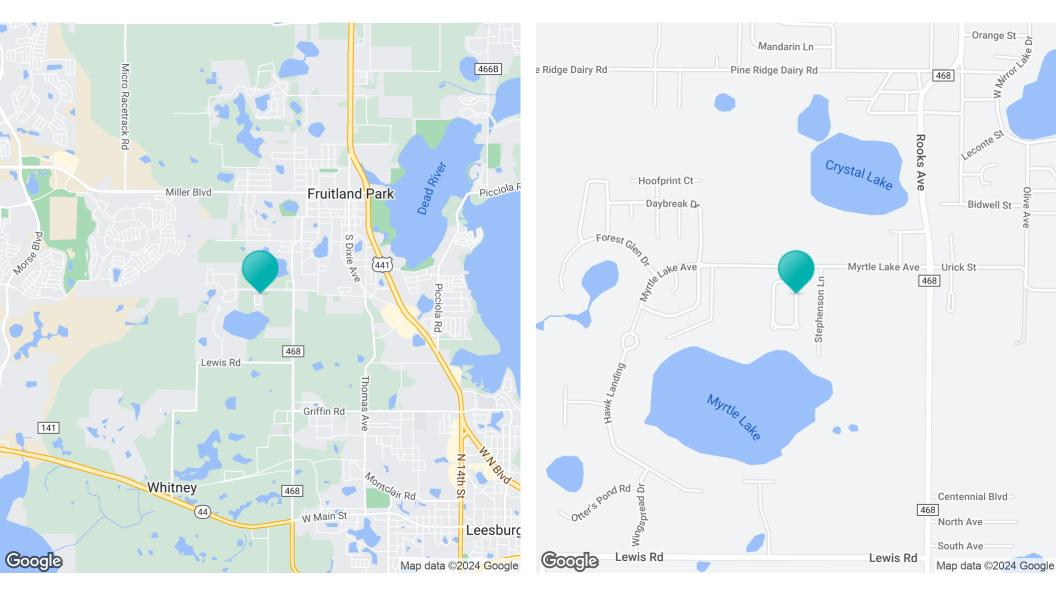






Location Map

5





Confidentiality & Disclaimer

All materials and information received or derived from Eshenbaugh Land Company, LLC its directors, officers, agents, advisors, affiliates and/or any third party sources are provided without representation or warranty as to completeness , veracity, or accuracy, condition of the property, compliance or lack of compliance with applicable governmental requirements, developability or suitability, financial performance of the property, projected financial performance of the property for any party's intended use or any and all other matters.

Neither Eshenbaugh Land Company, LLC its directors, officers, agents, advisors, or affiliates makes any representation or warranty, express or implied, as to accuracy or completeness of the any materials or information provided, derived, or received. Materials and information from any source, whether written or verbal, that may be furnished for review are not a substitute for a party's active conduct of its own due diligence to determine these and other matters of significance to such party. Eshenbaugh Land Company, LLC will not investigate or verify any such matters or conduct due diligence for a party unless otherwise agreed in writing. EACH PARTY SHALL CONDUCT ITS OWN INDEPENDENT INVESTIGATION AND DUE DILIGENCE.

Any party contemplating or under contract or in escrow for a transaction is urged to verify all information and to conduct their own inspections and investigations including through appropriate third party independent professionals selected by such party. All financial data should be verified by the party including by obtaining and reading applicable documents and reports and consulting appropriate independent professionals. Eshenbaugh Land Company, LLC makes no warranties and/or representations regarding the veracity, completeness, or relevance of any financial data or assumptions. Eshenbaugh Land Company, LLC does not serve as a financial advisor to any party regarding any proposed transaction. All data and assumptions regarding financial performance, including that used for financial modeling purposes, may differ from actual data or performance. Any estimates of market rents and/or projected rents that may be provided to a party do not necessarily mean that rents can be established at or increased to that level. Parties must evaluate any applicable contractual and governmental limitations as well as market conditions,vacancy factors and other issues in order to determine rents from or for the property.

Legal questions should be discussed by the party with an attorney. Tax questions should be discussed by the party with a certified public accountant or tax attorney. Title questions should be discussed by the party with a title officer or attorney. Questions regarding the condition of the property and whether the property complies with applicable governmental requirements should be discussed by the party with appropriate engineers, architects, contractors, other consultants and governmental agencies. All properties and services are marketed by Eshenbaugh Land Company, LLC in compliance with all applicable fair housing and equal opportunity laws.

Eshenbaugh Land Company is a licensed real estate brokerage firm in Florida and William A. Eshenbaugh is the broker of record.

