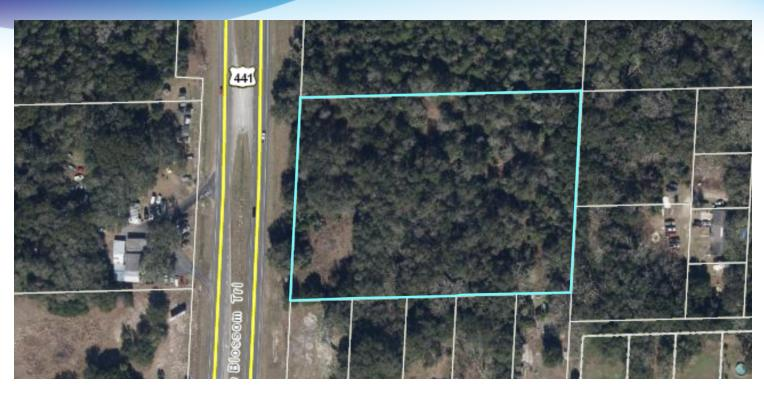
EXECUTIVE SUMMARY

• 6075 N Orange Blossom Trl Mount Dora, FL 32757



OFFERING SUMMARY

Sale Price: \$699,000

Price / Acre: \$160.690

Lot Size: 4.35 Acres

Zoning: A-1

APN#: 04-20-27-0000-00-061

PROPERTY OVERVIEW

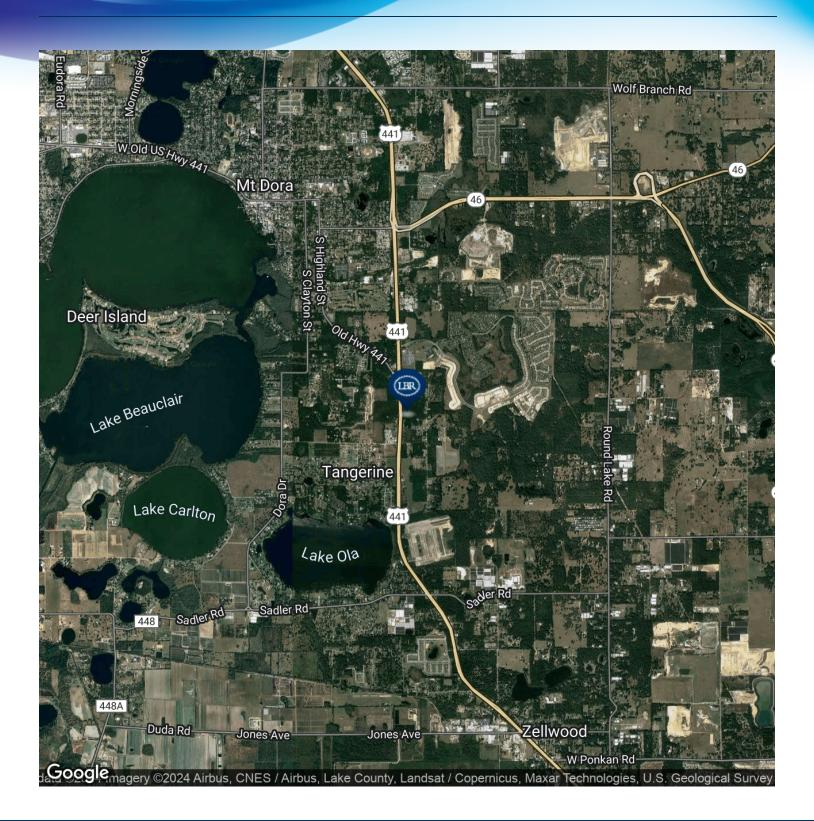
Offered at \$699,000, seize the opportunity to acquire approximately 4.35 acres of prime land at 6075 N Orange Blossom Trail in Mount Dora. With a survey available from the seller, this strategically located parcel presents endless potential for residential development, agricultural endeavors, or private estate creation.

LOCATION OVERVIEW

Discover an exceptional opportunity on the land at 6075 N Orange Blossom Trail, Mount Dora, offering approximately 4.35 acres of prime real estate. Currently zoned for Agriculture and with a future land use designation of RS 1/1, this parcel presents diverse possibilities for development. Whether you envision a residential community, a private estate, or an agricultural venture, this property's strategic location and ample space provide the foundation for realizing your vision. With easy access to urban amenities while maintaining a tranquil ambiance, seize the potential of this coveted parcel for your next project in Mount Dora.

LOCATION MAP

• 6075 N Orange Blossom Trl Mount Dora, FL 32757



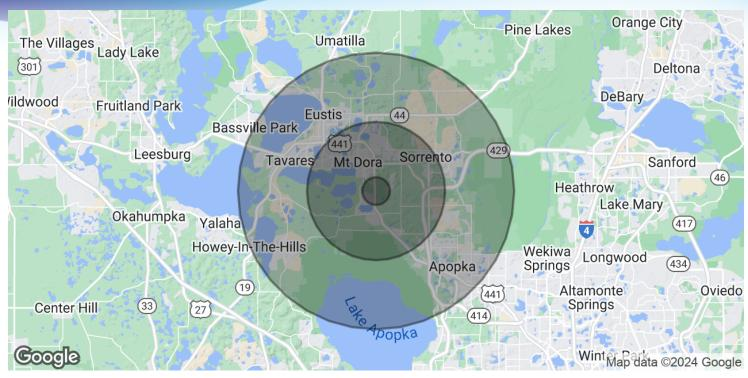
JEFFERY T. ROBISON, CCIM

President | Broker 321.722.0707 X13 jeff@teamlbr.com Lightle Beckner Robison, Inc.

321.722.0707 • teamlbr.com 70 W. Hibiscus Blvd., Melbourne, FL 32901

DEMOGRAPHICS MAP & REPORT

• 6075 N Orange Blossom Trl Mount Dora, FL 32757



POPULATION	I MILE	5 MILES	10 MILES
Total Population	1,526	41,018	153,457
Average Age	44.1	46.9	44.1
Average Age (Male)	44.5	47.4	42.8
Average Age (Female)	46.7	47.3	45.7
HOUSEHOLDS & INCOME	I MILE	5 MILES	10 MILES
HOUSEHOLDS & INCOME Total Households	I MILE 587	5 MILES 18,362	10 MILES 64,433
Total Households	587	18,362	64,433
Total Households # of Persons per HH	587 2.6	18,362 2.2	64,433 2.4

^{*} Demographic data derived from 2020 ACS - US Census