2.88 Acres for Commercial Development NAIS outhcoast NWC of SW Paar Dr. & SW Darwin Blvd., Port St. Lucie, FL 34953 SWFIGAVE **±2.88** Acres SW DARWIN BLYD SW PARRIOR

Presented by

Douglas Legler

Principal | Broker Associate +1 772 405 7778 douglas@naisouthcoast.com Casey Combs

Sales Associate +1 772 285 8769 ccombs@naisouthcoast.com FOR SALE:

\$1,295,000

2.88 Acres for Commercial Development

NWC of SW Paar Dr. & SW Darwin Blvd., Port St. Lucie, FL 34953

Property Features

Location: NW corner of SW Paar Dr. & SW Darwin Blvd.

Port St. Lucie, FL 34953

Site Size: ±2.88 Acres

Parcel ID: 4429-500-0001-000-1

Frontage: 360' on SW Paar Dr.

270' on SW Darwin Blvd.

Zoning: Neighborhood Commercial

Future Land Use: Commercial Limited

Property Overview

This 2.88-acre property is partially cleared and zoned for Neighborhood Commercial use. Located at the corner of SW Darwin Blvd. and SW Paar Dr., this parcel offers a premium location for future small business development among local residential customers.

An investor or owner-user could become the first to bring commercial services to this largely residential area. The parcel is perfectly situated to build a community retail plaza, professional offices, medical offices, or other local retail service.

This property is situated in a prime residential neighborhood surrounded by single-family homes, including Hammock Cove at Sawgrass Lakes, a gated community of 129 single-family homes. Other nearby communities include The Sanctuary at Sawgrass Lakes, The Estates at Sawgrass Lakes, Panther Trace at Sawgrass Lakes, and Crane Pointe at Sawgrass Lakes.





2.88 Acres for Commercial Development NWC of SW Paar Dr. & SW Darwin Blvd., Port St. Lucie, FL 34953

Sec. 158.120. - Neighborhood Convenience Commercial (CN)

- (A) Purpose. The purpose of the neighborhood convenience commercial zoning district (CN) shall be to locate and establish areas within the City which are deemed to be uniquely suited for the development and maintenance of limited commercial activities offering convenience goods and personal services to residents of the immediate neighborhood area; to encourage the grouping and interrelationship of established uses so as to permit a high level of pedestrian movement within the district; to designate those uses and services deemed appropriate and proper for location and development within said zoning district; and to establish development standards and provisions as are appropriate to ensure proper development and function of uses within the district.
- **(B) Permitted Principal Uses and Structures.** The following principal uses and structures are permitted, provided that maximum gross floor area of any one (1) use shall be five thousand (5,000) square feet. Outdoor sales and drive-through services of any type are prohibited.
 - (1) Any retail, business, or personal service use (including repair of personal articles only) conducted wholly within an enclosed building, including the retail sales of beer and wine for off and incidental on premises consumption in accordance with Chapter 110.
 - (2) Dry cleaning or laundry pick-up station for work to be sent elsewhere.
 - (3) Restaurant (not including drive-through facilities) with or without an alcoholic beverage license for on premises consumption of alcoholic beverages, in accordance with Chapter 110.
 - (4) Office for administrative, business, or professional use.

- (5) Enclosed assembly area 3,000 square feet or less, with or without an alcoholic beverage license for on premises consumption of alcoholic beverages, in accordance with Chapter 110.
- **(6)** One dwelling unit contained within the development which is incidental to and designed as an integral part of the principal structure.
- **(C) Special Exception Uses.** The following uses may be permitted only following the review and specific approval thereof by the City Council:
- (1) Enclosed assembly area over 3,000 square feet, with or without an alcoholic beverage license for on premises consumption of alcoholic beverages, in accordance with Chapter 110.
- (2) Publicly-owned or operated building or use.
- (3) Public utility facility, including water pumping plant, reservoir, and electrical substation.
- **(4)** Service station (as separate use or in conjunction with a permitted use).
- **(5)** Retail plant nursery with outside sales and storage of living plant material.
- **(6)** Retail convenience stores with or without fuel service station and without drive-through service.
- (7) Bars, lounges, and night clubs in accordance with Chapter 110.

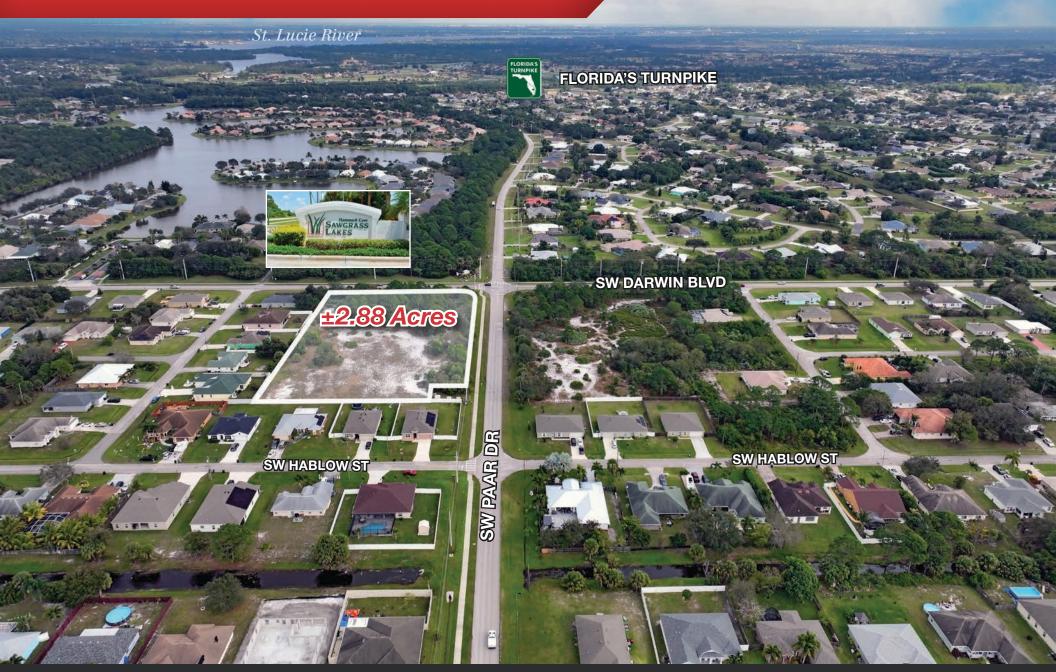
 $\hbox{(Ord. No. 98-84, § 1, 3-22-99; Ord. No. 02-124, § 1, 11-12-02; Ord. No. 10-03, § 1, 6-14-10; Ord. No. 11-79, § 1(Exh. A), 11-14-11; Ord. No. 15-85, § 1, 12-7-15; Ord. No. 20-25, § 2, 5-11-20) } \\$



Looking Northwest

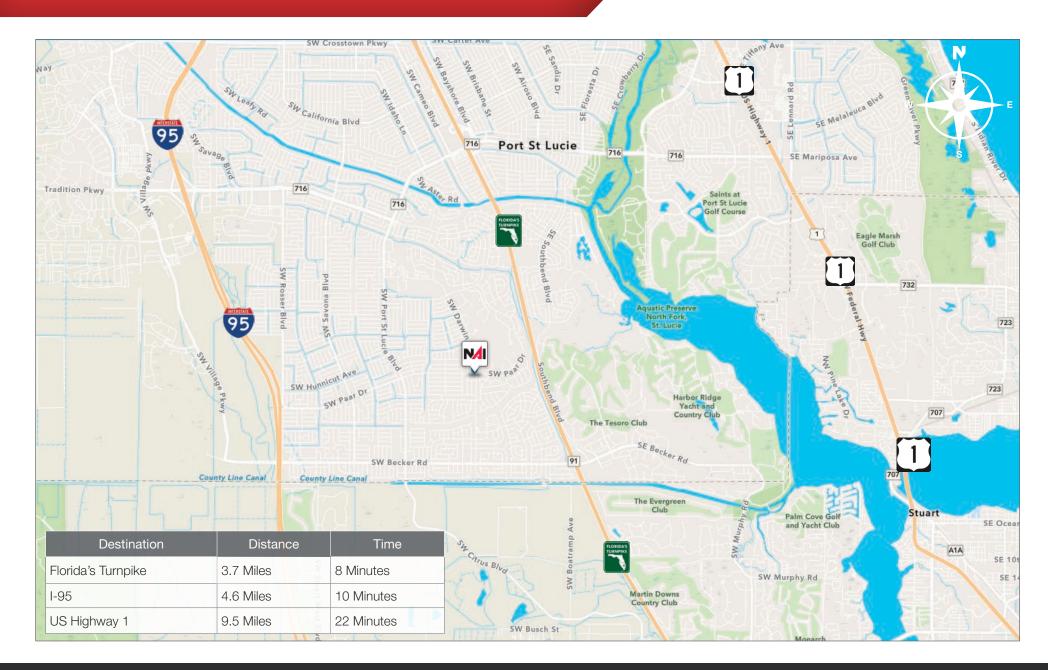






2.88 Acres for Commercial Development

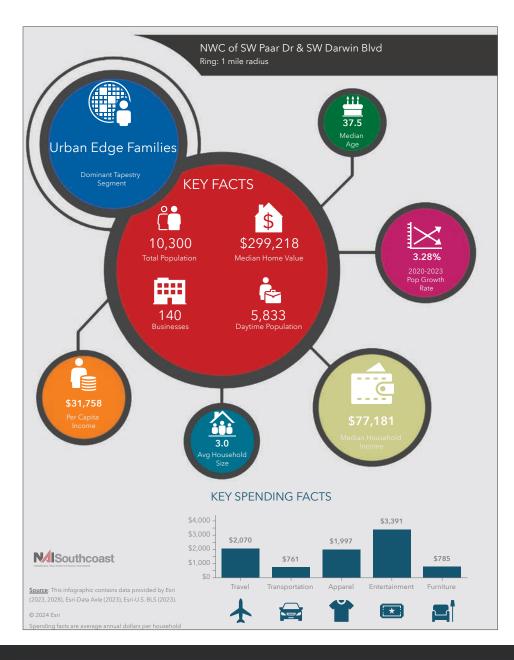
Drive Time



2.88 Acres for Commercial Development

NWC of SW Paar Dr. & SW Darwin Blvd., Port St. Lucie, FL 34953

2023 Demographics



Population

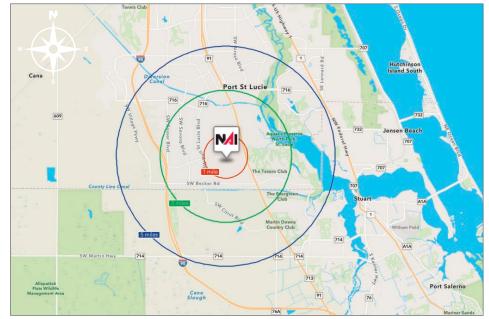
1 Mile: 10,3003 Mile: 60,4585 Mile: 132,161

Average Household Income

1 Mile: \$97,1473 Mile: \$102,8845 Mile: \$101,061

Median Age

1 Mile: 37.53 Mile: 38.75 Mile: 41.1



County Overview

St. Lucie County, Florida

Extensive, dependable transportation and easy access is the key to growth, and St. Lucie County has both in abundance. Interstate Highway 95 and U.S. Highway 1 provide easy access to the country's east coast, from Key West to Maine. The Florida Turnpike stretches from just south of Miami through northern-central Florida, while State Road 70 runs from U.S. Highway 1 in Fort Pierce west to Bradenton, Florida. St. Lucie County offers a plethora of transportation linkages which include rail, a custom-serviced international airport, and a deep-water port – all of which enable easy access to all St. Lucie County has to offer. The St. Lucie County International Airport is also one of the busiest general aviation airports in the state.

The county has a population of over 328,000 and has experienced growth of over 18% since 2010. The area economy is a blend of emerging life science R&D with traditional manufacturing, agriculture, tourism and services. St. Lucie County's natural resources are enviable, with more than 21 miles of pristine coastline and beaches, coral reefs, more than 20,000 acres of public parks and nature preserves, and miles of rivers and waterways.. The area boasts over 20 public and semiprivate courses, with prices ranging from upscale to very affordable, and the great weather allows for play all year round. St. Lucie County is home to Clover Park in Port St. Lucie, the Spring training home of the New York Mets.

The county is host to Indian River State College, an institution that has won national recognition for excellence and innovation applied toward training and education. St. Lucie County boasts 39 schools with a total of 41,409 students and 5,205 staff. The Economic Development Council of St. Lucie County (EDC) is a non-profit organization with the goal of creating more, high-paying jobs for residents by working in concert on agreed upon strategies to promote the retention and expansion of existing businesses, as well as attracting new ones to St. Lucie County. Workers employed in St. Lucie County are clustered in the Health Care and Social Assistance (18.4%), and Retail Trade (11.9%) industries. Workers living in St. Lucie County are concentrated in the Health Care and Social Assistance (16.3%), and Retail Trade (14.1%) industries. Since 2017 the EDC has facilitated 40 expansion and new attraction job creating projects with a net growth of building area of approximately 6,500,000 square feet.



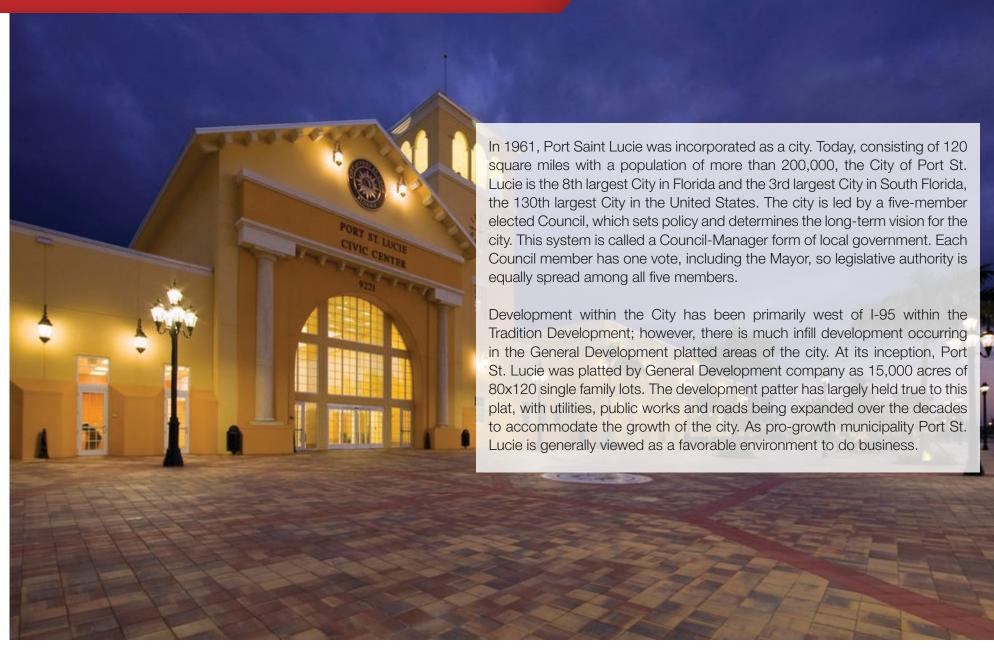






City Overview

Port St. Lucie, Florida



Presented by:



Douglas Legler
Principal | Broker Associate
+1 772 405 7778
douglas@naisouthcoast.com



Casey Combs
Sales Associate
+1 772 285 8769
ccombs@naisouthcoast.com

2.88 Acres for Commercial Development

NWC of SW Paar Dr. & SW Darwin Blvd., Port St. Lucie, FL 34953



FOR SALE:

\$1,295,000

