
## **EXECUTIVE SUMMARY**

• 2125 Dolphin Rd Titusville, FL 32780



### **OFFERING SUMMARY**

Sale Price:

Price / Acre:

¢115,000 F-

\$115,000

\$191,667

**Lot Size:** 0.6 Acres

Zoning: R-IB

**APN#:** 22-35-09-50-1-1

#### **PROPERTY OVERVIEW**

Fantastic opportunity to acquire  $\pm$ -0.60 acres at the SE lighted corner of Harrison St and S Park

Ave. Surrounded by high density R-3 zoned land. This parcel is zoned R1-B but has the possibility

to be re-zoned.

Traffic Counts:

Harrison St. - 6,400 AADT


S. Park Ave - 4.700 AAD

### **LOCATION OVERVIEW**

SE Corner of Harrison Street and S Park Ave

# **ADDITIONAL PHOTOS**

• 2125 Dolphin Rd Titusville, FL 32780





## **ADDITIONAL PHOTOS**

• 2125 Dolphin Rd Titusville, FL 32780

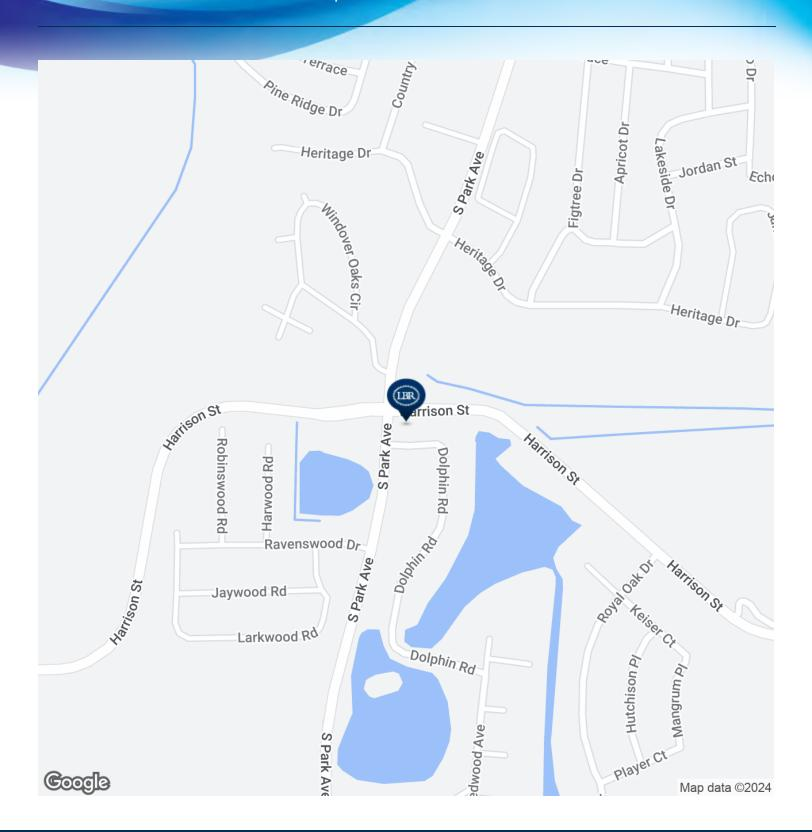


President | Broker 321.722.0707 X13 jeff@teamlbr.com

Lightle Beckner Robison, Inc.

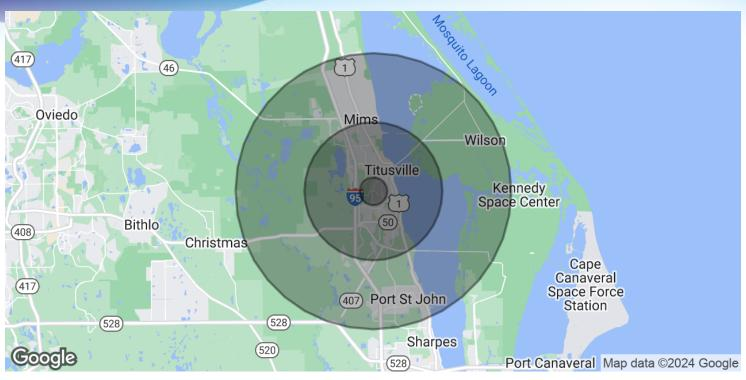
## **LOCATION MAP**

• 2125 Dolphin Rd Titusville, FL 32780



## **DEMOGRAPHICS MAP & REPORT**

• 2125 Dolphin Rd Titusville, FL 32780



POPULATION	I MILE	5 MILES	10 MILES
Total Population	5,987	53,619	90,458
Average Age	45.6	46.3	46.2
Average Age (Male)	42.5	46.1	45.8
Average Age (Female)	53.4	47.7	47.2
HOUSEHOLDS & INCOME	I MILE	5 MILES	10 MILES
Total Households	3,378	27,446	44,295
# of Persons per HH	1.8	2.0	2.0
Average HH Income	\$46,090	\$52,836	\$59,226
Average House Value	\$142,003	\$178,914	\$188,685
Average House value	\$142,003	\$1/8,914	\$188,685

<sup>\*</sup> Demographic data derived from 2020 ACS - US Census