



Property Overview





Sale Price \$1,500,000

OFFERING SUMMARY

Acreage: 59.44 Acres

Price / Acre: \$25,236

City: Lake Wales

County: Polk

Property Type:

Land: Land Investment,
Residential Development

Road Frontage: $1,270 \pm FT$

PROPERTY OVERVIEW

Approximately $60 \pm$ acres of vacant agriculture land, located in northeast Lake Wales. This property has potential for residential development in the future and has no wetlands. The current land use is Agriculture/Residential-Rural (A/RR).

There are two [2] structures on the property, a 1,200 SF Office building built in 1964 and a 3,200 SF Farm Implement Building built in 1970. This property can also be used for agricultural uses such as specialized agricultural service establishments, animal service establishments, and forestry-related facilities.

Florida Southeast Connection owns and operates a natural gas pipeline that traverses about 2,500 \pm FT across the property. (See page 8 & 9 for additional information).

Specifications & Features





SPECIFICATIONS & FEATURES

Land Types:

Uplands / Wetlands:

Soil Types:

Taxes & Tax Year:

Zoning / FLU:

Road Frontage:

Nearest Point of Interest:

Fencing:

Structures & Year Built:

- Land Investment
- Residential Development

60 acres uplands

- Tavares Fine Sand
- Candler Sand

\$6,383 [2023]

A/RR

1,270' on Saint Helena RD

Bok Tower US 17 US Hwy 27

Partially around property

1200 SF Office building built in 1964 3200 SF Farm Implement Building built in 1970

Location





LOCATION & DRIVING DIRECTIONS

Parcel: 272912 000000 012010 272912 000000 012020

GPS: 27.977915, -81.563662

From US 27 in Waverly take Waverly Rd east 2.3 mi to Scenic Hwy; go north on Scenic Hwy .4 mi to Tindel Camp Rd; go

Driving Directions:

east on Tindel Camp Rd 1 mi to Saint Helena Rd; go south on Saint Helena Rd about .4 mi; the property will be on the right.



Aerial Map






Soils Map



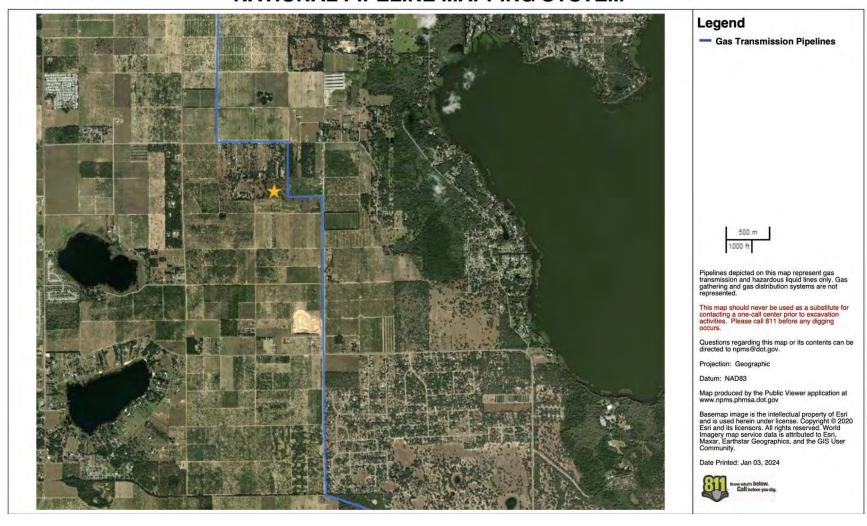


Gas Transmission Pipeline Map



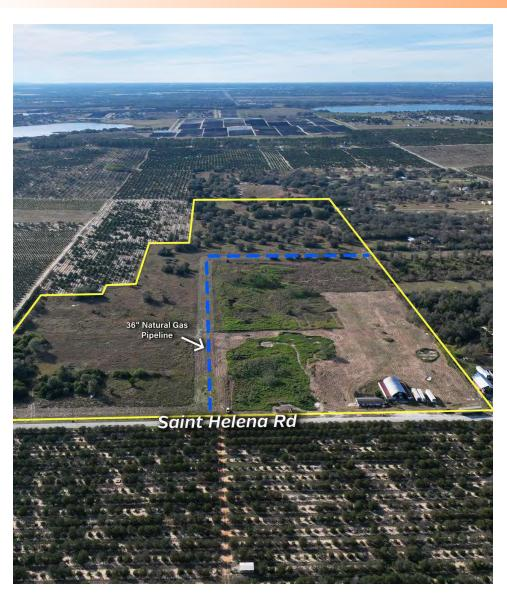


NATIONAL PIPELINE MAPPING SYSTEM



Florida Southeast Connection Pipeline Info





PIPELINE INFORMATION

Florida Southeast Connection (FSC) owns and operates the 126-mile Florida Southeast Connection Pipeline in central Florida. The underground natural gas pipeline, which commenced operations in June 2017, is regulated by the Federal Energy Regulatory Commission.

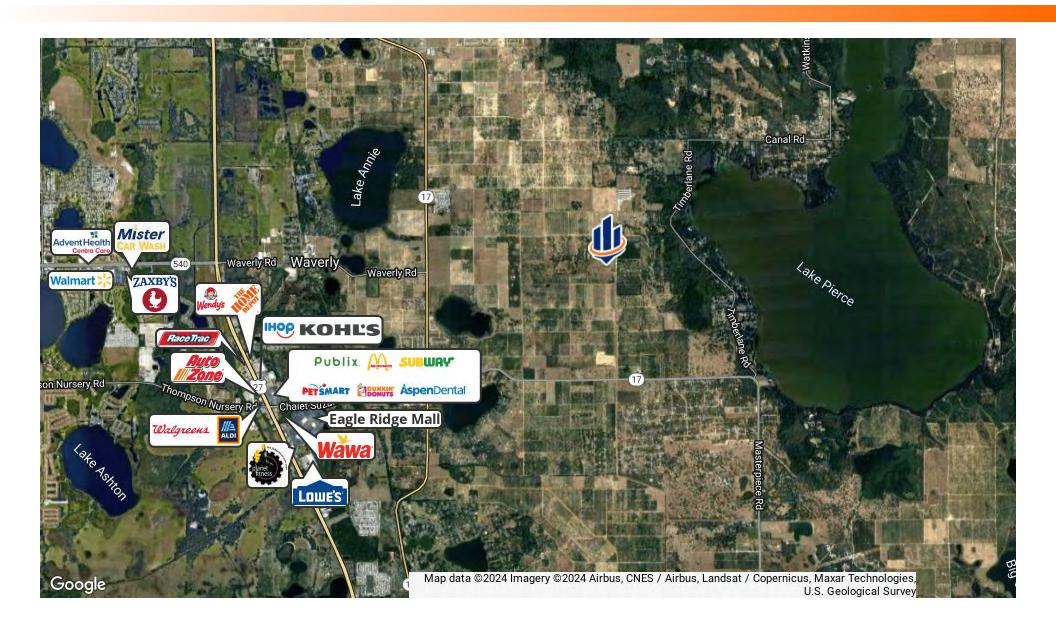
Roughly half a mile of the 36" natural gas pipeline extends across the property. FSC maintains a 50 Ft. right of way on the property. The pipeline is generally located at or close to the center of this ROW and is a 36" steel pipe.

No structures are permitted within the ROW, any utility, road or other entity that crosses the ROW has to be reviewed and approved by FSC Engineering team prior to construction. Additionally, no trucks (greater than ¾ ton pickups), construction equipment, land clearing equipment, etc. is permitted to enter, traverse or cross the ROW without pre-approved protection of the pipeline in place.

FSC has indicated they have no desire to prevent landowners, business owners or developers from making use of available land.

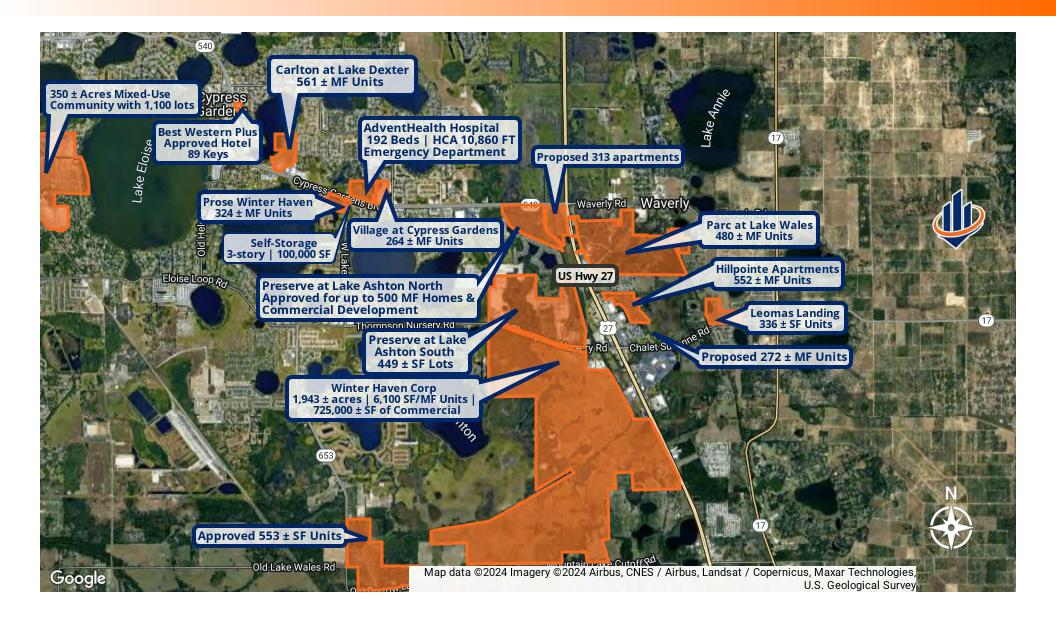
Retailer Map





Winter Haven Developments









Additional Photos















POLK COUNTY

FLORIDA

FOUNDED

COUNTY SEAT

AREA

1861

Bartow

POPULATION

DENSITY


1,875 sq. mi. WEBSITE

413.4 people/sq. mi.

775,084 (2023)

polk-county.net

Polk County is a leading contributor to the state's economy and politics. Citrus, cattle, agricul-ture, and the phosphate industry still play vital roles in the local economy, along with an in-crease in tourist revenue in recent years. The county's location between both the Tampa and Orlando metropolitan areas has aided in the development and growth of the area. Residents and visitors allke are drawn to the unique character of the county's numerous heritage sites and cultural venues, stunning natural landscapes, and many outdoor activities, making Polk the heart of central Florida.



One of America's **Best Brokerages**

APEX Top National Producer Dean Saunders, ALC, CCIM

Most Influential **Business Leaders** Dean Saunders, ALC, CCIM

Largest Commercial Real Estate Brokers in Tampa Bay

Ranked 210 on Inc. 5000 Regional List



For more information visit www.SVNsaunders.com

HEADOUARTERS

1723 Bartow Rd Lakeland, FL 33801 863,648,1528

ORLANDO

605 E Robinson Street, Suite 410 Orlando, Florida 32801 386.438.5896

NORTH FLORIDA

356 NW Lake City Avenue Lake City, Florida 32055 352.364.0070

GEORGIA

203 E Monroe Street Thomasville, Georgia 31792 229.299.8600

©2024 Saunders Ralston Dantzler Real Estate. All SVN® Offices Independently Owned and Operated SVN | Saunders Ralston Dantzler Real Estate is a full-service land and commercial real estate brokerage representing buyers, sellers, investors, institutions, and landowners since 1996. We are recognized nationally as an authority on all types of land, including agriculture, ranch, recreation, and residential development. Our commercial real estate services include property management, leasing and tenant representation, valuation, business brokerage, and advisory and counseling services for office, retail, industrial, and multifamily properties. Our firm also features an auction company, a forestry division, international partnerships, and extensive expertise in conservation easements. Located in Florida, Georgia, and Alabama, we provide proven leadership and collaborative expertise backed by the strength of the SVN® global platform.

























