

## **For Sale**

- 33 Acres
- Zoning: Agriculture
- Future Land Use: Urban Low
- Unknown amount of Flood Zone
- Great Visibility



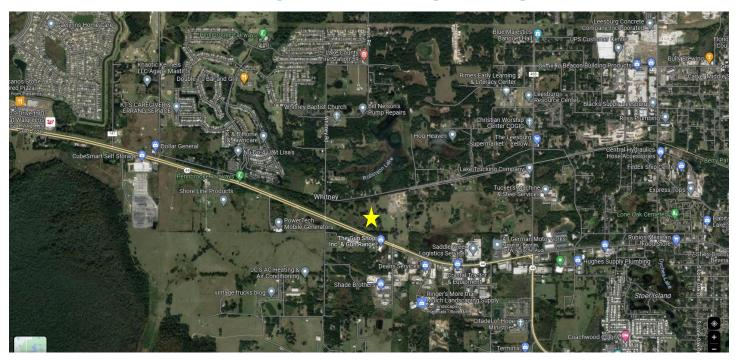
#### \$2,500,000

1315 SR-44 Leesburg, FL 34748



Danny Smith, ALC, CCIM Smith & Smith Realty, Inc. 10879 N US HWY 301, Suite 4 Oxford, FL 34484 352-748-5656 Dannysmith@ccim.net

### **Map of Property**



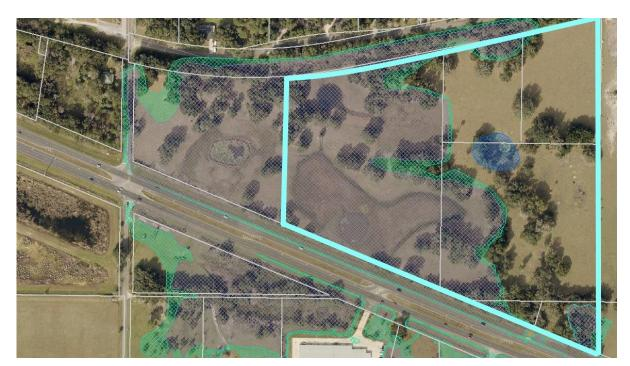
#### **Nearby Highways**

• SR-44

• CR 468

US 27/14th Street

# Flood Zone Map



# **Property Description**

This is your chance to own a piece of the action. About 33 +/- Acres with great visibility on SR 44. Property is made up of six parcels. An additional 7 +/- acre parcel is available for purchase as well, see MLS #: G5053829 for more information. Acreage in flood zone is unknown. It is up to buyer to verify how much is in the flood zone. These parcels are on the up and coming State Road 44. Approximately 1,426ft of frontage on SR 44 and close to everything. Currently zoned Agricultural. If wanting to develop it, property would need to be annexed into the City of Leesburg along with a zoning and land use change for whatever the purpose may be. Adjacent properties are zoned Industrial. Future land use is urban low density. Buyer to verify everything. Parcels are minutes away from Leesburg and just east of The Villages. Do not miss this opportunity!

Lake County Parcels: 20-19-24-0003-000-04200, 29-19-24-0100-000-00700, 29-19-24-0100-000-00701, 20-19-24-0003-000-04201, 20-19-24-0003-000-04203, 20-19-24-0003-000-04202

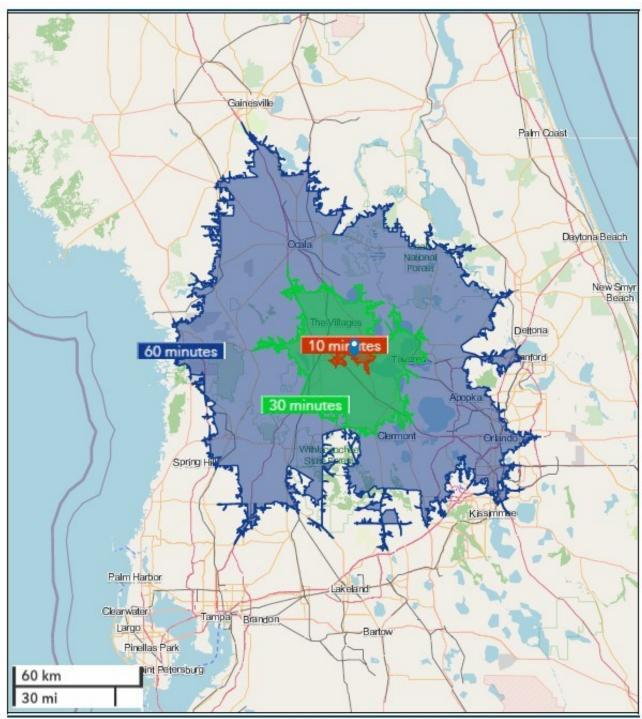
# **Demographic Profile**



# **Drive Time Map**



1315 SR-44, Leesburg, FL 34748



September 12, 2023

# **Traffic Count Map**



#### Traffic Count Map

34748, Leesburg, Florida Drive Distance: 1, 3, 5 mile radii Prepared by Esri Latitude: 28.81581

Longitude: -81.93398

