

FOR SALE

NORTH FORT MYERS

2.9± ACRES - COMMERCIAL LAND

PONDELLA RD. & HANCOCK BRIDGE SQ. DR.



TABLE OF CONTENTS

2.9± ACRES - Commercial Land

Pondella Rd. and Hancock Bridge Sq. Dr, North Fort Myers, FL 33908

Confidentiality & Disclaimer

All materials and information received or derived from **RE/MAX Realty Group** its directors, officers, agents, advisors, affiliates and/or any third party sources are provided without representation or warranty as to completeness, veracity, or accuracy, condition of the property, compliance or lack of compliance with applicable governmental requirements, developability or suitability, financial performance of the property, projected financial performance of the property for any party's intended use or any and all other matters.

Neither **RE/MAX Realty Group** its directors, officers, agents, advisors, or affiliates makes any representation or warranty, express or implied, as to accuracy or completeness of the any materials or information provided, derived, or received. Materials and information from any source, whether written or verbal, that may be furnished for review are not a substitute for a party's active conduct of its own due diligence to determine these and other matters of significance to such party. **RE/MAX Realty Group** will not investigate or verify any such matters or conduct due diligence for a party unless otherwise agreed in writing.

EACH PARTY SHALL CONDUCT ITS OWN INDEPENDENT INVESTIGATION AND DUE DILIGENCE.

Any party contemplating or under contract or in escrow for a transaction is urged to verify all information and to conduct their own inspections and investigations including through appropriate third party independent professionals selected by such party. All financial data should be verified by the party including by obtaining and reading applicable documents and reports and consulting appropriate independent professionals. RE/MAX Realty Group makes no warranties and/or representations regarding the veracity, completeness, or relevance of any financial data or assumptions. RE/MAX Realty Group does not serve as a financial advisor to any party regarding any proposed transaction. All data and assumptions regarding financial performance, including that used for financial modeling purposes, may differ from actual data or performance. Any estimates of market rents and/or projected rents that may be provided to a party do not necessarily mean that rents can be established at or increased to that level. Parties must evaluate any applicable contractual and governmental limitations as well as market conditions, vacancy factors and other issues in order to determine rents from or for the property.

Legal questions should be discussed by the party with an attorney. Tax questions should be discussed by the party with a certified public accountant or tax attorney. Title questions should be discussed by the party with a title officer or attorney. Questions regarding the condition of the property and whether the property complies with applicable governmental requirements should be discussed by the party with appropriate engineers, architects, contractors, other consultants and governmental agencies. All properties and services are marketed by Results Commercial in compliance with all applicable fair housing and equal opportunity laws.

Contents

PROPERTY INFORMATION	
LOCATION INFORMATION	
DEMOGRAPHICS	1
MORE INFORMATION - SITE PLAN - BUILDING RENDERING	14

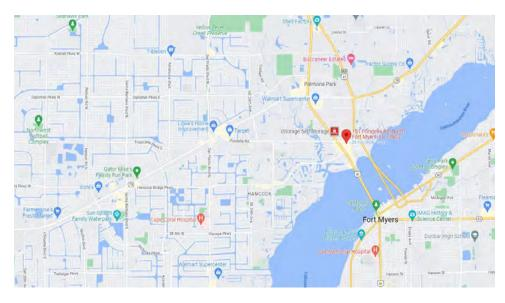


EXECUTIVE SUMMARY OVERVIEW

2.9± ACRES - Commercial Land

Pondella Rd. and Hancock Bridge Sq. Dr, North Fort Myers, FL 33908





OFFERING SUMMARY

Sale Price: \$1,200,000
Site Area Total: 126,324 SF
Lot Size Total: 2.9 acres

2022 Total Taxes: \$1,878.28

Zoning: C1-A

PROPERTY OVERVIEW

- RE/MAX Realty Group is pleased to present this 2.9 acre property in North Fort Myers, Florida.
- This has been fully approved for 150,000 SF of self storage, height restrictions waived.
- Commercial parcel located in between US 41 (Tamiami Trail) and Business 41 to the East.
- Ideal Uses: Self Storage, Lawn & Garden Supply Store, Rental or Leasing Companies, Auto Parts Store, Insurance Companies and much more.

ADDITIONAL PHOTOS

2.9± ACRES - Commercial LandPondella Rd. and Hancock Bridge Sq. Dr., North Fort Myers, FL 33908









Presented By:



ABOUT NORTH FORT MYERS, FL

Located in north-central Lee County north of the Caloosahatchee River across from the City of Fort Myers, North Fort Myers is one of the county's most diverse communities, featuring urban commercial centers and residential areas, suburban neighborhoods and commercial corridors, and rural lands.

As of the census of 2020 the population in North Fort Myers, FL is 42,719, an 8.6% increase from the previous census of 2010.

Caloosahatchee River



Springtime Farms & Adventure Park



Shell Factory & Nature Park



Echo Global Farms



Southwest Florida Eagles

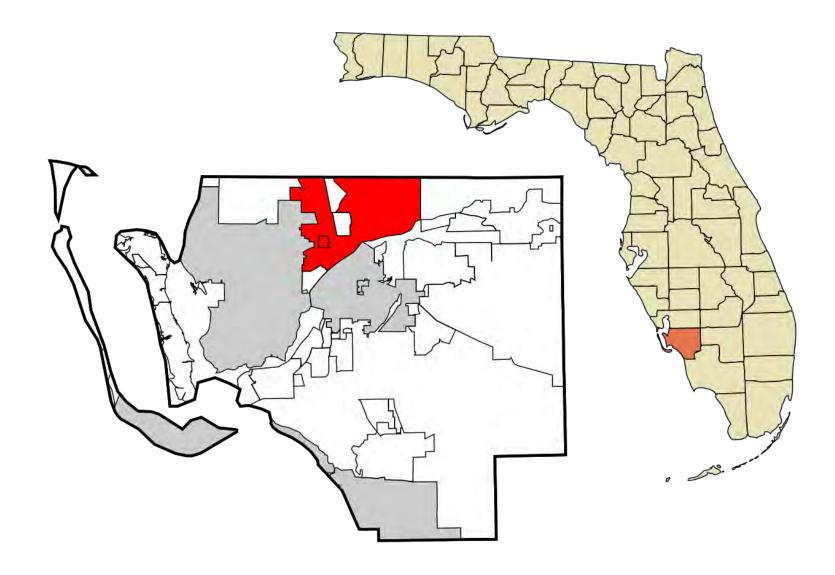


Magnolia Landing Golf & Country Club



REGIONAL MAP

North Fort Myers, FL



ZONING - C-1A COMMERCIAL DISTRICTS



C-1A, C-1 and C-2 Commercial Districts

Sec. 34-841. - Purpose and Intent.

The purpose and intent of the C-1A, C-1 and C-2 districts is to regulate the continuance of commercial and select residential land uses and structures lawfully existing in the C-1A, C-1 and C-2 districts as of August 1, 1986, and as originally permitted by the County Zoning Regulations of 1962, as amended, and 1978, as amended, respectively. Subsequent to February 4, 1978, mo land or water shall be rezoned into the C-1A, C-1 and C-2 districts, unless located within the mixed use overlay as identified on Lee Plan Map 1, Page 6. In no case shall new development be permitted in any existing C-1A, C-1 and C-2 district which is not consistent with Lee Plan Map

Sec. 34-844. - Use regulations table

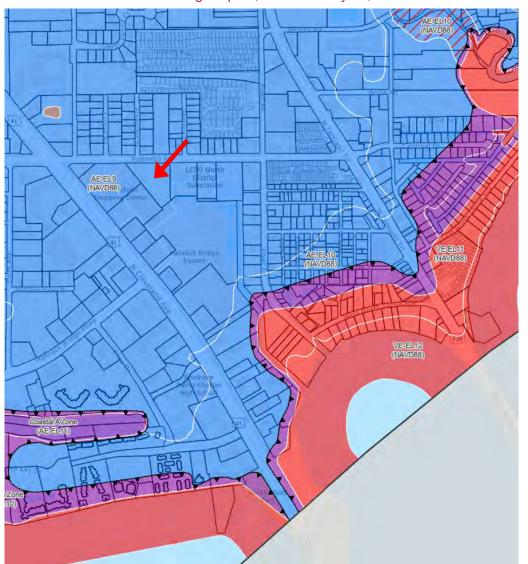
Use regulations for conventional commercial districts are as follows:

Storage:		C-1A	C-1	C-2
Indoor only	34-3001 et seq.	Р	Р	Р

FEMA - FLOOD MAPPING

2.9± ACRES - Commercial Land

Pondella Rd. and Hancock Bridge Sq. Dr., North Fort Myers, FL 33908





Coastal A Zone

Flood Zones

ZONE AE Explanation


Areas subject to inundation by the 1 percent annual chance flood event determined by detailed methods. Base Flood Elevations (BFEs) are shown. Mandatory flood insurance purchase requirements and floodplain management standards apply.

Flood Zones Defined

https://www.leegov.com/dcd/flood/defined

Find My Flood Zone

https://leegis.maps.arcgis.com/apps/instant/sidebar/index.html?appid=f1e5ab7d08514f93b1f04f252d42f389



DEMOGRAPHICS MAP & REPORT

2.9± ACRES - Commercial Land

Pondella Rd. and Hancock Bridge Sq. Dr., North Fort Myers, FL 33908

POPULATION	2 MILE	5 MILES	10 MILES
Total Population	20,382	147,237	438,329
Average Age	60.7	46.4	46.9

HOUSEHOLDS & INCOME	2 MILE	5 MILES	10 MILES
Total Households	10,348	62,394	185,395
# of Persons per HH	1.96	2.34	2.33
Average HH Income	\$73,933	\$74,461	\$88,678

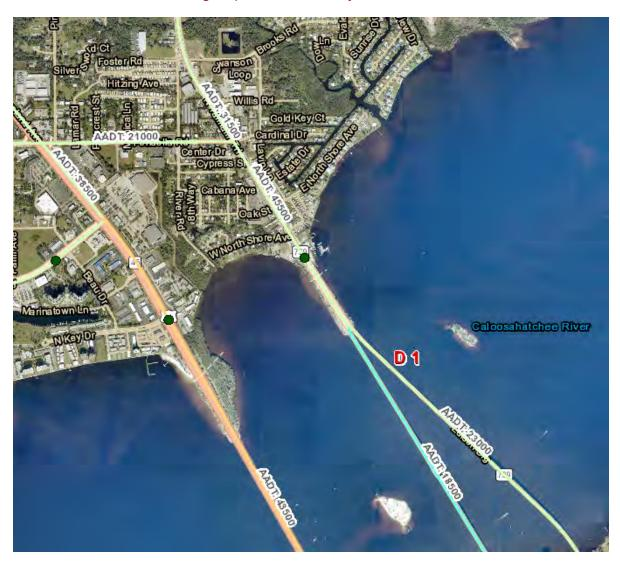
^{*} Demographic data derived from Esri forecasts for 2023.



TRAFFIC COUNTS

2.9± ACRES - Commercial Land

Pondella Rd. and Hancock Bridge Sq. Dr., North Fort Myers, FL 33908



TRAFFIC COUNT 2022

Pondella Rd 21,000 Vehicles Per Day

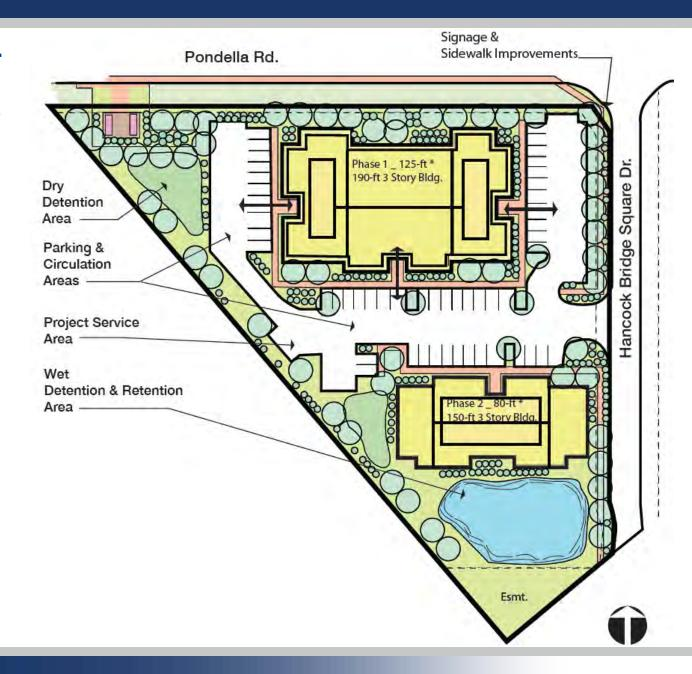
US 41 (Tamiami Trl) 38,500 Vehicles Per Day



ILLUSTRATION PLAN

THE PONDELLA ROAD 2.9 ac. SELF STORAGE FACILITY

A 150,000 SF Indoor Storage Public Warehouse



BUILDING RENDERING

THE PONDELLA ROAD 2.9 ac. SELF STORAGE FACILITY

A 150,000 SF Indoor Storage Public Warehouse



MEET THE TEAM

2.9± ACRES - Commercial LandPondella Rd. and Hancock B\rRidge Sq. Dr, North Fort Myers, FL 33908



Michael J. Frye, CCIM|CEO
Hall of Fame, Lifetime Achievement
Direct: (239) 281-0441
mfrye@ccim.net



Rachael Guertin
2022 Best of Fort Myers - Real Estate Agent
Direct: (239) 600-0038
rachaelsellsswfl@gmail.com