
We know this land.



Aerial







Property Description

PROPERTY DESCRIPTION

The offering consists of 3 commercial parcels located on State Road 56 at Wynfields Blvd in Wesley Chapel, FL are available for sale or ground lease. There are 2 parcels located on the north side of SR 56 that are 1.39+/- & 1.50+/- Acres. The third parcel is 5.03+/- Acres and located on the south side of SR 56 east of Wynfields Blvd.

PROPERTY SIZE

1.50+/- Acres (Village 19 on MPUD Map)1.39+/- Acres (Village 20 on MPUD Map)5.03+/- Acres (Village 23 & 26 on MPUD Map)

ZONING

1.50+/- Acre Parcel - Allows for up to 17,671 SF of C-1 Neighborhood Commercial Permitted Uses & Special Exception Uses 1.39+/- Acre Parcel - Allows for up to 16,459 SF of C-1 Neighborhood Commercial Permitted Uses & Special Exception Uses 5.03+/- Acre Parcel

1.54+/- Acres - Allows for up to 18,142 SF of C-1 Neighborhood Commercial Permitted Uses & Special Exception Uses 3.49+/- Acres - Allows for up to 41,000 SF of PO-2 Professional Office Zoning District Permitted Uses & Special Exception Uses

PARCEL ID

26-26-20-0000-00100-0026, 26-26-20-0000-00100-0021, 26-26-20-0000-00100-0022

ASKING PRICES

1.50+/- Acres - \$1,795,000 1.39+/- Acres - \$1,650,000 5.03+/- Acres - \$3,650,000

BROKER CONTACT INFO

Chris Bowers, CCIMBill Eshenbaugh, CCIM, ALCSenior BrokerPresident, Lic. Real Estate Broker813.287.8787 x8813.287.8787 x1chris@thedirtdog.comBill@TheDirtDog.com





Aerials





Aerial Looking East



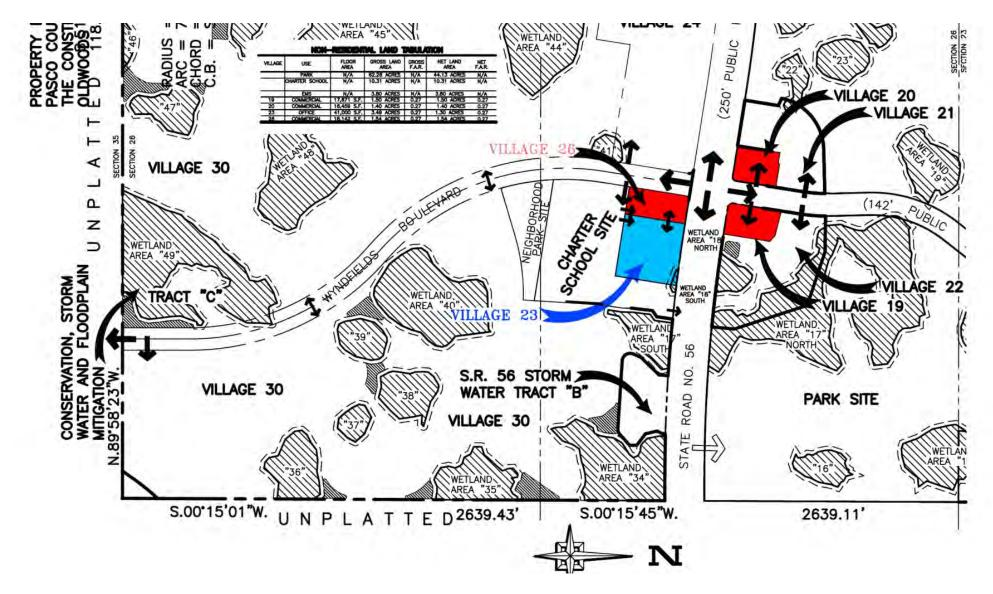


Aerial Looking West





MPUD Site Plans

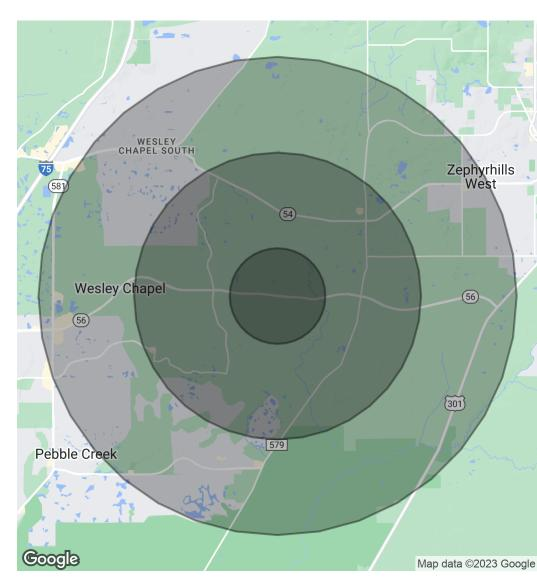




Demographics Map & Report

POPULATION	1 MILE	3 MILES	5 MILES
Total Population	1,975	29,186	88,910
Average Age	41.9	40.0	40.6
Average Age (Male)	43.2	40.0	40.3
Average Age (Female)	40.3	41.0	41.4
HOUSEHOLDS & INCOME	1 MILE	3 MILES	5 MILES
HOUSEHOLDS & INCOME Total Households	1 MILE 709	3 MILES 11,242	5 MILES 34,854
Total Households	709	11,242	34,854

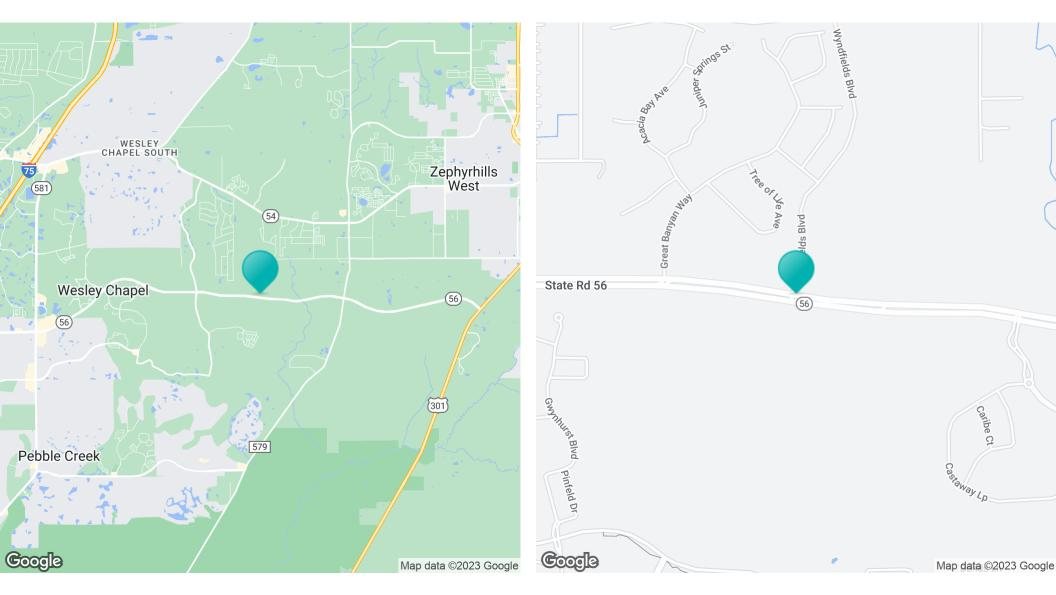
* Demographic data derived from 2020 ACS - US Census





Location Map

9





Confidentiality & Disclaimer

All materials and information received or derived from Eshenbaugh Land Company, LLC its directors, officers, agents, advisors, affiliates and/or any third party sources are provided without representation or warranty as to completeness , veracity, or accuracy, condition of the property, compliance or lack of compliance with applicable governmental requirements, developability or suitability, financial performance of the property, projected financial performance of the property for any party's intended use or any and all other matters.

Neither Eshenbaugh Land Company, LLC its directors, officers, agents, advisors, or affiliates makes any representation or warranty, express or implied, as to accuracy or completeness of the any materials or information provided, derived, or received. Materials and information from any source, whether written or verbal, that may be furnished for review are not a substitute for a party's active conduct of its own due diligence to determine these and other matters of significance to such party. Eshenbaugh Land Company, LLC will not investigate or verify any such matters or conduct due diligence for a party unless otherwise agreed in writing. EACH PARTY SHALL CONDUCT ITS OWN INDEPENDENT INVESTIGATION AND DUE DILIGENCE.

Any party contemplating or under contract or in escrow for a transaction is urged to verify all information and to conduct their own inspections and investigations including through appropriate third party independent professionals selected by such party. All financial data should be verified by the party including by obtaining and reading applicable documents and reports and consulting appropriate independent professionals. Eshenbaugh Land Company, LLC makes no warranties and/or representations regarding the veracity, completeness, or relevance of any financial data or assumptions. Eshenbaugh Land Company, LLC does not serve as a financial advisor to any party regarding any proposed transaction. All data and assumptions regarding financial performance, including that used for financial modeling purposes, may differ from actual data or performance. Any estimates of market rents and/or projected rents that may be provided to a party do not necessarily mean that rents can be established at or increased to that level. Parties must evaluate any applicable contractual and governmental limitations as well as market conditions,vacancy factors and other issues in order to determine rents from or for the property.

Legal questions should be discussed by the party with an attorney. Tax questions should be discussed by the party with a certified public accountant or tax attorney. Title questions should be discussed by the party with a title officer or attorney. Questions regarding the condition of the property and whether the property complies with applicable governmental requirements should be discussed by the party with appropriate engineers, architects, contractors, other consultants and governmental agencies. All properties and services are marketed by Eshenbaugh Land Company, LLC in compliance with all applicable fair housing and equal opportunity laws.

Eshenbaugh Land Company is a licensed real estate brokerage firm in Florida and William A. Eshenbaugh is the broker of record.

